# Online Mapping and Motion Planning under Uncertainty for Safe Navigation in Unknown Environments

Èric Pairet, *Member, IEEE*, Juan David Hernández, *Senior Member, IEEE*, Marc Carreras, *Member, IEEE*, Yvan Petillot, *Member, IEEE*, Morteza Lahijanian, *Member, IEEE* 

Abstract-Safe autonomous navigation is an essential and challenging problem for robots operating in highly unstructured or completely unknown environments. Under these conditions, not only robotic systems must deal with limited localisation information, but also their manoeuvrability is constrained by their dynamics and often suffer from uncertainty. In order to cope with these constraints, this manuscript proposes an uncertainty-based framework for mapping and planning feasible motions online with probabilistic safety-guarantees. The proposed approach deals with the motion, probabilistic safety, and online computation constraints by: (i) incrementally mapping the surroundings to build an uncertainty-aware representation of the environment, and (ii) iteratively (re)planning trajectories to goal that are kinodynamically feasible and probabilistically safe through a multi-layered sampling-based planner in the belief space. Indepth empirical analyses illustrate some important properties of this approach, namely, (a) the multi-layered planning strategy enables rapid exploration of the high-dimensional belief space while preserving asymptotic optimality and completeness guarantees, and (b) the proposed routine for probabilistic collision checking results in tighter probability bounds in comparison to other uncertainty-aware planners in the literature. Furthermore, real-world in-water experimental evaluation on a non-holonomic torpedo-shaped autonomous underwater vehicle and simulated trials in an urban environment on an unmanned aerial vehicle demonstrate the efficacy of the method as well as its suitability for systems with limited on-board computational power.

Note to Practitioners—Emergent robotic applications require operating in previously unmapped scenarios. This manuscript presents a unified mapping-planning strategy that enables robots to navigate autonomously and safely in harsh environments.

Index Terms—Online Motion Planning under Uncertainty, Online Mapping, Sampling-based Motion Planning, Safe Autonomous Navigation in Unknown Environments, Field Robotics

## I. INTRODUCTION

Autonomous robots have been increasingly employed to assist humans notably in hazardous or inaccessible environments in recent years. Examples include rescue missions

È. Pairet was with the Edinburgh Centre for Robotics (University of Edinburgh and Heriot-Watt University), UK. He is now with the Technology Innovation Institute (TII), Abu Dhabi, UAE (email: eric.pairet@tii.ae).

J.D. Hernández is with the Centre for Artificial Intelligence, Robotics and Human-Machine Systems (IROHMS), Cardiff University, UK (email: hernandezvegaj@cardiff.ac.uk).

M. Carreras is with the Computer Vision and Robotics Institute, University of Girona, Spain (email: marc.carreras@udg.edu).

Y. Petillot is with the Edinburgh Centre for Robotics (University of Edinburgh and Heriot-Watt University), UK (email: y.r.petillot@hw.uk).

M. Lahijanian is with the Department of Aerospace Engineering Sciences, University of Colorado Boulder, CO, USA (email: morteza.lahijanian@colorado.edu).

in disaster response scenarios [7], in-water ship hull [31] and wind turbine inspections [51], and deep underwater and space exploration [4, 74], among many others. A fundamental requirement for a robot engaged in any of these applications is to be adept at navigating autonomously through highly unstructured and hostile environments. However, this is not a trivial task due to limited or complete lack of prior knowledge about the environment in which the robot has to operate. This implies that the robot has to base its decision making on on-board sensors despite their limited accuracy. In addition, the robot itself might suffer from poor localisation, as well as restricted and uncertain manoeuvrability. Therefore, even though challenging, it is essential to jointly consider all these motion and sensory constraints as well as their associated uncertainties, when planning for navigation actions. This problem becomes particularly more challenging in safety-critical missions where the robot's safety must be ensured at all times.

Although there exist alternative methodologies addressing each of the above-mentioned issues individually, limited attention has been devoted to the autonomous navigation problem in unknown environments as a whole [44]. The classical algorithms known as simultaneous localisation and mapping (SLAM) enable a mobile robot to concurrently build and use a map to estimate its location [17]. These algorithms rely on identifying distinctive landmarks which can bound the uncertainty of both the environment representation and the robot localisation. Nonetheless, even for scenarios rich in features, there are always some residual uncertainties. More recently, online motion planning frameworks have been developed to empower a mobile robot to compute navigation actions in unexplored environments while accounting for the system's motion capabilities, e.g., [11, 21, 27–29, 68, 76, 80]. These approaches, however, do not cope with any source of uncertainty and employ ad-hoc heuristics which lack quantified safety guarantees. The few attempts to ensure safety through probabilistic methods, such as [12, 35, 71], are generally computationally expensive, built on strong assumptions, and commonly suppose a complete prior environment knowledge. Therefore, they are unsuitable for applications requiring online computations to deal with unknown environments.

In this context, our previous framework guaranteed (in compliance with a user-defined minimum probability of safety) the robot's safety when navigating through unexplored environments [55]. The underlying strategy consisted of an iterative mapping-planning scheme capable of continuously modifying the vehicle's motion plan towards a desired goal according to the incremental environmental awareness. At any time, the

resulting motion plan was guaranteed to be feasible and safe in face of localisation, mapping and motion uncertainties. Despite the promising results achieved with this iterative mappingplanning scheme, its underlying formalisation had some limitations. Namely, the framework was exclusively tailored to cope with a low-dimensional robot (3 degrees of freedom (DoFs)) navigating in an unknown, symmetrically structured, twodimensional (2D) workspace. The initially proposed mappingplanning scheme and its constituent components would scale poorly when dealing with systems and scenarios of higher complexity. More demanding problems exacerbate the curses of dimensionality and computational load to guarantee probabilistic safeness in face of uncertainties. Such challenge motivated the development of this follow-up work to extend the framework's capabilities to suit the requirements of a larger group of robotic systems and environments.

Building on our previous mapping-planning scheme [55], the main contribution of this manuscript is in threefold:

- Multi-layered planning strategy capable of rapid search in high-dimensional belief spaces, with asymptotical optimality and probabilistic completeness guarantees.
- Probabilistic map fusion that efficiently retrieves environmental uncertainties in form of a cumulative map, while dealing with overlapping local submaps.
- Probabilistic collision checking routine, which rapidly evaluates the validity of a state subject to uncertainties by trading the tightness of the safety bound for computational efficiency, while accounting for the tail events.

Our new contributions in the framework's key constituent components are supported with rigorous theoretical development and thorough experimental evaluations. These novel advancements allow for faster online motion planning and more efficient evaluation of uncertainties. Consequently, the improved framework is now capable to compute navigation actions online for high-dimensional systems and more challenging unknown environments, while providing safety guarantees. To the best of the authors' knowledge, this is the first generic architecture capable of jointly dealing with kinodynamic and probabilistic constraints in unknown environments online. Both the precedent and new framework are analysed and compared in multiple scenarios with different interesting real-world<sup>1</sup> and simulated<sup>2</sup> physical systems. The experimental results demonstrate the suitability of the proposed method to address the challenge of probabilistically-safe autonomous navigation in unknown environments, while being suitable for systems with limited on-board computational power.

The remainder of this manuscript is organised as follows. Section II provides a comprehensive review of the literature and the corresponding contribution of this paper. Then, Section III formally defines the considered problem. In Section IV, an overview of the framework is presented, and then the mapping and planning components are detailed in Section V and VI, respectively. The description of the framework is

followed by a thorough analysis of its key constituent features and its performance and capabilities as a whole in Section VII. Finally, the paper concludes with a discussion in Section VIII.

## II. RELATED WORK

This section gives a brief overview of prior work on planning under kinodynamic constraints and planning under uncertainty, as well as frameworks for online mapping-planning. Finally, this section discusses all contributions of this work with respect to the latest related literature.

# A. Planning under Kinodynamic Constraints

Planning under kinodynamic constraints deals with the challenge of computing trajectories which are feasible according to the vehicle's motion capabilities. This problem is commonly formulated as finding a trajectory between two points through the system's state space. The robotics literature offers various approaches to tackle this problem.

One strategy is to represent the continuous state space as a lattice space, i.e., a graph where edges correspond to a reduced set of precomputed motion primitives. Then, the motion planning problem can be efficiently solved using graph search algorithms. For the particular case of a carlike system, the motion primitives can be defined as a set of lines and arcs to build a geometric state lattice [16, 67]. These approaches can find the shortest path, but the transition between segments presents abrupt changes in angular velocity, which could only be achieved by a system capable of infinite angular acceleration. More complex lattice space definitions allow the consideration of more restrictive concatenation rules and richer sets of primitive motions, e.g., [20, 62], at the cost of more memory usage and more computationally expensive queries. Even though planning in lattice spaces has proven to be suitable for many applications, it requires the crafting of a set of motions such that the resulting lattice offers, at least, one suitable solution to the planning problem. Some works in the learning community have addressed this difficult and time-consuming task with data-driven techniques [14]. However, the resulting set of motions still represents a very limited range of the real dynamic capabilities of the robot. This is undesirable in applications where the environment is not known in advance, and where having the entire dynamic range of motions available for planning can be critical to finding a suitable solution. All in all, lattice-based methods struggle with planning in high-dimensional state spaces.

To deal with kinodynamic constraints, sampling-based motion planners offer great opportunities, e.g., [32, 36, 38]. Most sampling-based planners, however, lose their asymptotic optimality guarantees when a steering function does not exist in the system's kinodynamically constrained state space. To cope with this limitation, there are different assumptions and heuristics that can be applied at the expense of longer computational times. For example, Webb and van den Berg proposed a version of the *asymptotic optimal RRT* (RRT\*) which can deal with kinodynamic constraints of systems with linearisable dynamics [78]. If the system's dynamics are not linearisable, asymptotic optimality can be obtained in any

<sup>&</sup>lt;sup>1</sup>A mission through a real breakwater structure with an *autonomous underwater vehicle* (AUV) can be seen in: https://youtu.be/dTejsNqNC00.

<sup>&</sup>lt;sup>2</sup>A mission in the DARPA Subterranean Challenge 2019 scenario with an *unmanned aerial vehicle* (UAV) can be seen in: https://youtu.be/I5X\_QFKDpeI.

planner by augmenting the dimensionality of the state space to account for the search cost [25]. However, this strategy implies solving the planning problem repeatedly to improve the cost of the solution at each iteration, consequently being unsuitable for applications with online requirements. Finally, the *stable sparse RRT* (SST) planner offers asymptotically near-optimal guarantees by means of a shooting approach, which consists of expanding the tree from the node with the lowest cost within a neighbourhood of pre-defined  $\delta$ -radius [41].

Planning in high-dimensional spaces with multiple constraints poses a challenge for classical planners and typically result in long computation times if a solution can be found at all. In such problems, a common approach to boost performance is via a multi-layered planning scheme. The key idea is to leverage from a lead to guide (warm-start) the search. In this regard, an interesting approach is the incremental trajectory optimization for motion planning (ITOMP) algorithm, which interleaves planning and optimisation; the planner is given a fixed time budget to find a solution, which is then used as a warm-start for the optimiser [58]. Work in [63, 64] introduced a synergistic three-layered planner: the high-level planner uses discrete search to initially determine those candidate regions (from a decomposed representation of the environment), which might contain part of the final solution; a low-level planner employs a sampling-based motion planner to find a solution; a middle layer updates the candidate regions according to the considered constraints. However, the proposed combination of planners does not guarantee asymptotic optimality, and the discrete planner becomes slow for high dimensional problems. Palmieri et al. presented the Theta\*-rapidly-exploring random tree (RRT) scheme, which first uses the Theta\* path planner to compute a lead path, which is then employed to bias the search of the RRT planner [57]. This approach, however, lacks asymptotic optimality guarantees given that the second planner is an RRT. More recently, a multi-layered approach based on the RRT\* as a lead planner and the SST as the final planner has been proposed in [76]. The final planner's search space is strictly constrained around the lead path, raising concerns about the completeness guarantees of the overall architecture.

#### B. Planning under Uncertainty

An essential capability for any autonomous robot is to operate in the presence of uncertainty [13]. Sources of uncertainty relevant to autonomous systems fall into four types [39]:

- Uncertainty in localisation: the robot's location is uncertain with respect to the environment. This issue is particularly critical in robots operating in GPS-denied environments, or for systems suffering from low-accuracy state estimation.
- Uncertainty in motion (dynamics): the future robot state cannot be predicted accurately, either because of discrepancies between the considered and the real system's dynamic behaviour, or due to limited precision in the system's command tracking.
- Uncertainty in the environmental awareness: the robot has inexact or incomplete information about its surroundings (e.g., obstacle location). This issue can arise from

- inaccuracies in the a priori map, or imperfect and noisy exteroceptive sensory capabilities.
- Disturbances in the operational environment: the robot is subject to external factors, such as wind, atmospheric turbulences or water currents, which make the robot deviate from the planned trajectory, thus compromising the reliability of deterministic path planning techniques.

This section scrutinises relevant planning strategies dealing with any of the three first sources of uncertainty. Given the scope of our work, terrain traversability analysis methods (e.g., [19, 24, 54]) are excluded from this review.

One approach that is popular among existing planners is based on discrete Markov processes. This strategy models the evolution of the system in the environment and generates a policy over the approximated Markov states. Examples of such motion planners include *stochastic motion roadmap* (SMR) [5] and *incremental Markov decision process* (iMDP) [33]. These methods have shown to be effective and provide optimality guarantees in terms of probability of reaching a desired goal; however, they assume perfect knowledge about the environment. Works such as [47] have extended these techniques to partially unknown environments. Nonetheless, their large computational times remains the main hurdle in applications with fully-unknown environments or requiring online planning.

Another approach to deal with uncertainties in planning is by means of feedback controllers and sampling-based planners. Van Den Berg et al. proposed the linear quadratic Gaussian (LQG) motion planning method, which finds the best path simulating the performance of LQG on all extensions of an RRT [75]. This idea was later applied in roadmaps to propose the feedback-based information roadmap (FIRM) [1]. This method, though, relies on full a priori awareness of the environment to explore the belief space offline, to then quickly perform queries online. Consequently, this strategy is not suitable for planning applications where the a priori information about the environment, if available, is not fully informative. A similar strategy is used in [2] for simultaneous localisation and planning. Alternatively, Sun et al. presented the highfrequency replanning (HFR) architecture, a strategy which leverages from an LQG and a multi-thread RRT, allowing to continuously replan in the face of alterations in the robot or environment space, while accounting for uncertainties. However, the asymptotic optimality guarantees of such a method can only be assured in multi-threaded implementations.

An alternative approach to dealing with uncertainty is the chance-constraint strategy. In these methods, instead of maximising the probability of success, the objective is to find a path that satisfies a minimum safety probability constraint. The challenge in incorporating this method in planners lies in the computation of the safety probability over plans. In [9], linear chance constraints are combined with disjunctive linear programming to perform probabilistic convex obstacle avoidance. This concept was extended and integrated into a sampling-based planner, leading to the *chance constrained RRT* (CC-RRT) [45] and the CC-RRT\* [46]. These approaches evolve the system's dynamics in an open-loop fashion, hence growing the uncertainty unboundedly forward in time. To improve accuracy, linear chance-constraints was applied after

propagation of the system's state conditioned on the precedent states being collision-free [59]. Such a strategy is commonly referred to as truncating the distribution estimating the system's state, and its usage in planning led to the CC-RRT\*-D planner [43]. The advantage of chance-constraint-based methods is that satisfying plans can be computed quickly, making them desirable for online applications. They are, however, built on strong assumptions which result in overly conservative calculations, and rely on the prior knowledge of a convex environment. Nonetheless, chance-constraint methods are still widely used in the planning community to deal with localisation, motion and environmental uncertainties, e.g., [12, 71].

In recent years, planners based on various discretization methods have been developed to deal with limited computational power or online planning requirements in face of uncertainty. Majumdar and Tedrake proposed a precomputed library of funnels to efficiently estimate the system's kinodynamic and uncertainty propagation in three-dimensional (3D) environments [48]. However, library-based approaches consider a reduced set of the real system's capabilities which can endanger the efficacy of the planner. Another approach in favour of performance consists in approximating the computation of the probability of collision to a discrete support [55, 71]. This strategy truncates the infinite expand of the belief in a bounded patch considered to contain a large portion of the belief's probability mass. In our previous work [55], all uncertainties were projected onto a discrete support, referred to as kernel, whose resolution resembled the optimal one for online mapping applications. Although considering a discrete support for the computation of the probability of collision allows for quick calculations, none of the works using such technique actually normalises the calculations for the probability mass laying outside the patch, i.e., tail events. Therefore, they cannot offer guarantees on the compliance of the probabilistic safety constraints.

# C. Frameworks for Online Mapping-Planning

Limited attention has been devoted to the navigation problem as a whole, especially in the face of uncertainties. Note that the navigation requirements differ from those of coverage path planning, for which there is a perpendicular literature thread, e.g., [23, 37]. Current navigation frameworks in the robotics literature are built on strong assumptions which could endanger (or completely neglect) some of the essential requirements for safe navigation in undiscovered environments. Some of the prerequisites are the ability to create an uncertaintyaware representation of the environment, such that uncertainties about the environment can be considered at the planning stage. It is also crucial to ensure completeness guarantees, i.e., the ability of finding a solution if one exists, and among many others, being capable of guaranteeing the vehicle's safety at any time during the mission. Ideally, an online mappingplanning framework should be able to find paths quickly while offering asymptotic optimality guarantees.

A common strategy for online navigation is to continuously replan in the face of changes in the robot's pose or the environment awareness. Scherer et al. endowed an UAV with the capability to map online with an occupancy probabilistic grid, to then guide itself towards the goal with a combination of global and local potential field-based planners [69]. Along this line, navigation in 3D environments by mapping from stereo vision and planning with the RRT was considered in [6]. The resulting paths of these approaches do not account for kinodynamic constraints nor safety guarantees. Alternatively, in [42], the local planner of the RRT approximated an UAV capabilities by 3D Dubins paths. Nevertheless, none of these approaches considers any of the multiple sources of uncertainty in the mapping nor the planning stage, thus not providing any theoretical performance or safety guarantees.

More recently, [29] proposed an online framework to build an uncertainty-aware map and plan over it using the RRT. However, the resulting paths do not meet kinodynamic nor safety constraints. Instead, proposals in [27, 28] presented an online framework to plan paths under motion constraints for AUVs, but their approach assumes zero uncertainty. Whilst their framework succeeded in solving start-to-goal queries in unexplored real-world environments, their planner used ad-hoc heuristics to estimate the solution's associated risk, and approximated the system's dynamics with Dubins curves. Frameworks can employ multi-layered schemes to scope the complexity of online constrained planning in a subregion of the entire planning space, e.g., [18, 76]. Authors in [80] presented a multirepresentation, multi-heuristic A\* planner capable of jointly dealing with mobile-base and manipulation planning in unknown environments while accounting for localisation uncertainty via heuristics. Despite all methods have been tested in real-world environments, the underlying frameworks lack of theoretical analysis and do not provide a measure of robustness or quantified safety guarantees.

## D. Closely Related Contributions

An early version of the work presented in this manuscript has appeared before [55]. This consisted of a simpler framework that proved to be suitable for real-world motion planning problems, but its applicability was strictly limited to underwater robots operating at constant depth, i.e., 2D workspaces. This motivated the development of this follow-up work to extend the framework's capabilities to suit the requirements of a larger group of robotic systems and environments. Overall, given the precedent efforts by the authors, this manuscript provides the following contributions:

- An online mapping-planning framework that probabilistically guarantees the robot safety during navigation tasks in unknown environments (see Section IV).
- A mapping strategy using local submaps that builds an uncertainty-aware map (Section V). These calculations now, in contrast to [55], include efficient retrieval of environmental uncertainties and consider probabilistic map fusion to deal with overlapping local submaps.
- A multi-layered planner that guides the search in the high-dimensional belief space (Section VI), in contrast to the uniform search of the single-layered planner in [55].
   Our planner satisfies kinodynamic constraints and probabilistic safety guarantees, while providing probabilistic completeness and asymptotic optimality guarantees.

- A rapid probabilistic collision checking routine (Section VI-C). In contrast to [55], the calculations now include a controllable confidence level  $\alpha$  that allows to trade the tightness of the safety bound for computational efficiency, while correcting for the tail events (i.e., the probability mass excluded by the confidence level).
- A thorough evaluation of the whole framework and its key constituent components (see Section VII). Besides robot deployments on challenging real-world environments, this assessment, in contrast to [55], now includes rigorous analysis on different scenarios and dynamical systems.

Our contributed advancements allow for faster online motion planning and more efficient evaluation of uncertainties. Consequently, the framework now can compute probabilistically safe navigation actions online for high-dimensional systems and more challenging unknown environments.

## III. PROBLEM FORMULATION

In this work, the focus is on the challenging problem of safe autonomous navigation in unexplored environments. To start with, the robotic system must be capable of perceiving and creating a consistent representation of the surroundings despite its potentially uncertain localisation. The perceived surroundings must be encoded efficiently such that the robot can exploit it online for planning purposes. Besides the mapping requirements, the process of planning navigation actions towards a desired goal is challenging by itself. The robot must not only account for its limited and uncertain manoeuvrability, but also for the evolving awareness and uncertainty of the surroundings as the robot moves. This section provides formal definitions for these uncertainties and the problem of safe autonomous navigation in unexplored environments. Table I summarises the nomenclature used through this manuscript.

# A. Motion Uncertainty and Constraints

Consider a mobile robot that operates in a workspace  $\mathcal{W} \subset \mathbb{R}^{n_w}$ , where  $n_w \in \{2,3\}$ , under motion uncertainty. The uncertainty in the robot's motion can be due to many reasons, e.g., unmodelled dynamics or noise in actuation, and can be described in several ways. In this work, inspired by [8, 26, 40, 52], the evolution of the uncertain robotic system is assumed to follow a Gaussian process. That is, the robot state  $\mathbf{x}_k$  at every time step k is defined by a Gaussian distribution:

$$\mathbf{x}_k \sim \mathbf{b}_k = \mathcal{N}(\hat{\mathbf{x}}_k, \ \Sigma_{\mathbf{x}_k}),$$
 (1)

where  $b_k$  is referred to as the *belief* of  $\mathbf{x}_k$  and is fully defined by mean  $\hat{\mathbf{x}}_k$  and covariance  $\Sigma_{\mathbf{x}_k}$ . The set of all beliefs is called the belief space and denoted by  $\mathcal{B}$ . Intuitively,  $\mathcal{B}$  is an uncertain representation of the state space  $\mathcal{X}$ . Mean  $\hat{\mathbf{x}} \in \mathcal{X} \subseteq \mathbb{R}^{n_x}$  is the nominal state of the robot and evolves according to:

$$\hat{\mathbf{x}}_{k+1} = f(\hat{\mathbf{x}}_k, \ \mathbf{u}_k),\tag{2}$$

where  $f: \mathcal{X} \times \mathcal{U} \to \mathcal{X}$  captures the nominal (known) dynamics of the robot, and  $\mathbf{u}_k \in \mathcal{U} \subset \mathbb{R}^{n_u}$  is the system's control input. Covariance  $\Sigma_{\mathbf{x}_k} \in \mathbb{R}^{n_x \times n_x}_{>0}$  describes the uncertainty around the nominal robot state and evolves according to:

$$\Sigma_{\mathbf{x}_{k+1}} = g(\Sigma_{\mathbf{x}_k}, \, \mathbf{u}_k), \tag{3}$$

where  $g: \mathbb{R}^{n_x \times n_x} \times \mathcal{U} \to \mathbb{R}^{n_x \times n_x}_{>0}$  is the covariance function. Examples of Gaussian processes for robots with unicycle and fixed-wing dynamics are provided in Appendix A. Methods for modelling robots with (partially) unknown dynamics as Gaussian processes are discussed in [34, 52].

# B. Environment Uncertainty

Some applications in robotics lack a complete awareness of the environment, either because there is no information of the surroundings or due to the presence of dynamic elements in the workspace. This work scopes the mapping requirements to undiscovered static environments. In order to reveal the obstacles in the environment, the robot is equipped with exteroceptive sensors, such that it can autonomously explore the surroundings as it moves, i.e., to integrate into the map the obstacles when they are inside the sensor's detection range. Importantly, most sensors uniquely detect points on the boundary of a nearby obstacle.

This work assumes no uncertainty in the robot local observations denoted by  $\mathbf{h}_k$ . To transform this local observation from the robot frame to the global frame, let  $\mathbf{h}_k \sim \mathcal{N}(\hat{\mathbf{h}}_k, 0)$ . Bearing in mind that the robot's location might be uncertain with respect to the global frame  $\mathbf{b}_k \sim \mathcal{N}(\hat{\mathbf{x}}_k, \Sigma_{\mathbf{x}_k})$ , the observed point is represented in the global frame as:

$$\mathbf{b}_O = \mathbf{b}_k \oplus \mathbf{h}_k,\tag{4}$$

$$= \mathcal{N}(\hat{\mathbf{x}}_k \oplus \hat{\mathbf{h}}_k, \ \mathbf{J}_{1 \oplus} \Sigma_{\mathbf{x}_k} \mathbf{J}_{1 \oplus}^T), \tag{5}$$

Symbol	Description		
$\begin{array}{c} \textbf{Generic definitions} \\ \mathcal{W} \\ \mathcal{X} \\ \mathcal{B} \\ \mathcal{U} \end{array}$	workspace state space belief space control space		
$\begin{aligned} \mathbf{b}_k &= \mathcal{N}(\hat{\mathbf{x}}_k, \ \Sigma_{\mathbf{x}_k}) \\ \mathbf{b}_A^B &= \mathcal{N}(\hat{\mathbf{x}}_A^B, \ \Sigma_A^B) \end{aligned}$	state belief at time k state belief of A as seen from B		
Framework W R R'	global frame robot base frame planning frame		
$\begin{array}{l} \textbf{Mapping} \\ \mathcal{M} \\ \mathcal{L}\mathcal{M} \\ F_O(\mathbf{x}) \\ F_{\mathcal{X}} \end{array}$	probabilistic map awareness local submap occupancy probability at $\mathbf{x}$ cumulative map over $\mathcal{X}$		
$\begin{aligned} & \textbf{Planning} \\ & b_{\text{start}} \\ & \mathcal{X}_{\text{goal}} \\ & \mathcal{B}_{\text{goal}} \\ & p_{\text{goal}} \\ & p_{\text{safe}} \end{aligned}$	estimated system state at start goal region in state space goal region in belief space minimum probability of goal minimum probability of safety		
$\begin{array}{l} \Delta T_{MP} \\ \Delta T_L \\ \Delta T_C \end{array}$	overall planning budget time lead planner budget time constrained planner budget time		
ξ' Χ' ξ	lead geometric path lead region in state space feasible and safe trajectory		

TABLE I: Summary of the nomenclature in this document.

where  $b_O \sim \mathcal{N}(\hat{\mathbf{x}}_O, \Sigma_{\mathbf{x}_O})$  is the result of the Gaussian relationships via a compounding operator  $\oplus$  explained in Appendix B. From these uncertain points  $\mathbf{x}_O$ , the robot constructs a probabilistic map  $\mathcal{M}$ . Then, the obstacle occupancy probability for point  $\mathbf{x} \in \mathcal{X}$  denoted by  $F_{\mathcal{X}}(\mathbf{x})$  is the sum of the normally distributed densities in  $\mathcal{M}$ . The cumulative sum over all space  $\mathcal{X}$  is called cumulative map and denoted by  $F_{\mathcal{X}}$ .

# C. Probabilistic Safety Guarantees

The system's and the environment's uncertainty are jointly considered to guarantee the vehicle's safety. More specifically, the probability of the system being in collision with an obstacle in the environment at time k is characterised by:

$$p_{\text{collision}}(b_k, \mathcal{M}) = \int_{\mathcal{X}} b_k(\mathbf{x}) F_{\mathcal{X}}(\mathbf{x}) d\mathbf{x}$$
$$= \int_{\mathcal{X}} \mathcal{N}(\mathbf{x} | \hat{\mathbf{x}}_k, \Sigma_{\mathbf{x}_k}) F_{\mathcal{X}}(\mathbf{x}) d\mathbf{x}, \quad (6)$$

where  $F_{\mathcal{X}}(\mathbf{x})$  is the cumulative obstacle occupancy probability, as introduced in Section III-B. Then, given a minimum probability of safety  $p_{\text{safe}}$ , we require  $1-p_{\text{collision}}(b,\,\mathcal{M})\geq p_{\text{safe}}$  for every belief b on the trajectory in order to probabilistically guarantee the robot's safety.

# D. Planning Problem

Therefore, the planning problem considered in this work seeks a dynamically feasible trajectory in the belief space  $\mathcal{B}$  which is probabilistically safe. Formally, let  $\mathcal{B}_{goal} \subset \mathcal{B}$  denote the set of all belief states that correspond to the desired goal region  $\mathcal{X}_{goal}$  in the environment as:

$$\mathcal{B}_{\text{goal}} = \{ b \in \mathcal{B} \mid \int_{\mathcal{X}_{\text{goal}}} b(\mathbf{x}) d\mathbf{x} \ge p_{\text{goal}} \},$$
 (7)

where  $p_{\rm goal}$  is the minimum probability that a belief must satisfy for being considered to be in the goal region. Then, the constrained planning problem is to compute a sequence of controls  $\mathbf{u}_0, \mathbf{u}_1, \dots, \mathbf{u}_{T-1} \in \mathcal{U}$  that result in a dynamically-feasible trajectory  $\xi:[0,\ T] \to \mathcal{B}$  for the robotic system described by (1), (2), and (3) such that  $\xi(0) = b_{\rm start} \in \mathcal{B}$ , i.e., the system state at the beginning of the mission,  $\xi(T) \in \mathcal{B}_{\rm goal}$ , and  $1 - p_{\rm collision}(\xi(t),\ \mathcal{M}) \geq p_{\rm safe}$  for all  $t \in [0,\ T]$ .

# IV. FRAMEWORK FOR ONLINE NAVIGATION

This manuscript presents a framework that endows a robotic system with the capability of safely navigating through unknown environments. This is achieved by means of online mapping and online motion planning of trajectories that meet motion and probabilistic constraints. The framework, depicted in Figure 1, is threefold: (i) a mapping module that incrementally builds an uncertainty-aware map, (ii) a planning module that continuously computes a safe and feasible trajectory towards the goal, and (iii) a framework manager that coordinates the overall framework's execution. The remainder of this section describes the manager's strategy to control the interaction between the two core modules of the framework, i.e., the

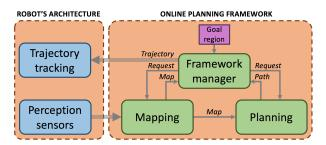


Fig. 1: Framework for online mapping and motion planning under kinematic and uncertainty constraints.

mapping (see Section V) and the planning (see Section VI). Note that although the framework's description focuses on the online navigation challenge, the proposed online scheduling intrinsically solves the offline motion planning problem.

The framework manager coordinates the mapping (MAPPER) and planning (PLANNER) modules according to the pipeline presented in Algorithm 1. This is, given the desired goal region  $\mathcal{B}_{\text{goal}}$  and the required probabilistic safety guarantees  $p_{\text{safe}}$ , the manager conducts an iterative process until the system reaches the predefined goal region (line 7). An iteration consists of solving an updated version of the underlying motion planning problem which accounts for any alteration to the system's state and environment awareness.

Each iteration starts by predicting a planning frame R' that corresponds to the robot state at the time the current's iteration solution will be available (line 8). Calculating a suitable planning frame is essential to guarantee the continuity and feasibility between consecutive plans. As the framework iterates each  $\Delta T_{MP}$  and it has full knowledge of the plan in execution  $ongoing\_traj$ , calculating a planning frame which is suitable after  $\Delta T_{MP}$  is formulated as a state prediction problem. This is, given the current robot state  $\mathbf{x}_R^W$  and the set of subsequent controls  $\mathbf{u}$  involved in the execution of  $ongoing\_traj$ ,  $\mathbf{x}_{R'}^W$  is computed by integrating (2)-(3) for the time-horizon  $\Delta T_{MP}$ . Then, the manager retrieves from the MAPPER the current environment awareness as a cumulative map  $F_{\mathcal{X}}^{R'}$  relative to R' (line 9). Both the predicted planning frame R' and the updated cumulative map  $F_{\mathcal{X}}^{R'}$  are provided to the PLANNER (line 10 and 11).

Before proceeding to solve the updated planning problem, the current plan in execution  $ongoing\_traj$ , if any, is probabilistically checked for collision according to the current uncertainty-aware map  $F_{\mathcal{X}}^{R'}$ . In the event of  $ongoing\_traj$  not being any longer valid, the framework manager dispatches to the robot the segment  $ongoing\_traj$  of  $ongoing\_traj$  that is still safe (line 12 and 13). This approach prevents the vehicle from stopping every time that a trajectory gets partially invalidated while ensuring its safety.

Finally, the PLANNER attempts to solve the planning problem by growing a new tree in  $\mathcal{B}$  for a specific amount of time  $\Delta T_{MP}$  (line 14). The PLANNER tries to find a near-optimal trajectory which meets kinematic and probabilistic constraints within the allocated time budget  $\Delta T_{MP}$ , and returns a  $new\_traj$  if one is found (line 15). The newly found  $new\_traj$  is uniquely dispatched

to the robot when it fulfils the selection criteria defined in satisfiesCriteria() (line 16 to 18). This work bases the selection criteria satisfiesCriteria() on the length of the trajectory;  $new\_traj$  is dispatched if length( $new\_traj$ )  $\leq$  length( $ongoing\_traj$ ), where length( $ongoing\_traj$ ) =  $\infty$  if  $ongoing\_traj$  is partially invalidated, i.e., it does not reach the goal region  $\mathcal{B}_{goal}$ .

Note that the computations in line 8 and 9 are low demanding and they can be scheduled in parallel to the main execution of the framework's pipeline. Therefore, the overall iteration rate of the framework is  $1/\Delta T_{MP}$ , as solving the planning problem (line 14) is the unique process of the framework that requires a non-negligible amount of time.

Given the nature of the problem of navigation in unknown environments, it may be possible that a feasible and probabilistically safe trajectory towards the goal region does not exist. Therefore, the framework is endowed with a contingency plan that attempts to return the vehicle nearby the deployment location  $b_{\text{start}}$ . This contingency plan gets activated when the planner has not been able to find a solution in the last  $n_{cp}$ consecutive iterations, where  $n_{cp}$  is a user-defined safety value. In the event of the contingency plan getting activated, the MANAGER is re-initialised with the new planning problem. Note that if the environment awareness is highly uncertain, there might not exist a trajectory towards the new goal region. In this situation, not considering the previous map information for planning would allow the vehicle moving safely towards the deployment location. In case no feasible motion plan is found to return to the deployment location, an emergency manoeuvre should be performed, e.g., coming to complete stop for ground vehicles, going to the water surface for AUVs, and immediate landing for UAVs. Alternatively, one might consider to ensure the existence of a contingency plan at any time as in [22], but doing so under uncertainties is not trivial.

# V. INCREMENTALLY MAPPING UNKNOWN ENVIRONMENTS VIA LOCAL MAPS

Incrementally exploring the environment with a locationuncertain system leads to an uncertain representation of the surroundings. Under these conditions, obtaining a consistent and reliable representation of the entire environment is a challenging task commonly addressed with probabilistic inference approaches. These algorithms rely on gathering data from which distinctive features (landmarks) can be extracted and used to bound the uncertainty of the environment representation and system localisation. Nonetheless, even for scenarios rich in features, there are always some residual uncertainties. Moreover, onboard perception sensors usually suffer from noises, which compromise the accuracy of the environment representation. All these issues motivate the need of an environment representation that jointly explains captures the uncertainty on the true obstacle's localisation and the detection confidence according to the sensor model, while being suitable for motion planning. In this work, such a representation is referred to as probabilistic map.

This section details the undertaken mapping approach, which builds a set of local occupancy submaps whose base

# **Algorithm 1:** MANAGER( $\mathcal{B}_{goal}$ , $p_{safe}$ )

```
2 \mathcal{B}_{goal}: Goal region
 3 p_{\text{safe}}: Required probabilistic safety guarantees
 4 begin
      ongoing\_traj \leftarrow \emptyset
      PLANNER.loadProblem(\mathcal{B}_{	ext{goal}},\ p_{	ext{safe}})
      while not isGoalAchieved() do
 7
          /* Predict planning frame
                                                         */
          R' \leftarrow pedictFrame(ongoing traj)
 8
          /* Retrieve cumulative map
          F_{\mathcal{X}}^{R'} \leftarrow \texttt{MAPPER.getMap}(R')
          /* Update planning problem
          PLANNER.setNewFrame(R')
          PLANNER.updateMap(F_{\chi}^{R'})
          /* Check ongoing plan
                                                         */
          if not PLANNER.isValid(ongoing_traj) then
12
           dispatchPath(ongoing_traj)
13
          /* Solve planning problem
          PLANNER.solve(\Delta T_{MP})
          /* Dispatch best valid plan
          new_traj ← planner.getSolution()
15
16
          if satisfiesCriteria(new traj) then
             ongoing traj ← new traj
17
             dispatchPath(ongoing traj)
18
```

poses are uncertain with respect to a global frame (see Section V-A). Each submap is an occupancy grid map, which provides an efficient strategy to encode the incremental environment awareness (see Section V-B) and retrieve information about the environment occupancy (see Section V-C and Section V-D). This overall mapping strategy has proven to be suitable for real-time robotic mapping and planning applications in our previous work [55], and despite being out of the scope of this manuscript, has also shown to be effective for online mapping and localisation applications [29].

# A. Global Map as a Set of Local Submaps

There are different alternatives to represent the incremental knowledge of an environment, e.g., [3, 53, 66, 77]. The framework presented in this manuscript encodes the environment  $\mathcal{M}$  via a set of n local stochastic submaps [60, 61] due to its demonstrated efficiency on dealing with applications requiring real-time robotic localisation, mapping and planning [29, 55]. Formally, the local submaps method is defined as:

$$\mathcal{M} = \{ \mathcal{L}\mathcal{M}_1, \dots, \mathcal{L}\mathcal{M}_n \}, \tag{8}$$

$$\mathcal{LM}_i = \left\{ \{ \mathbf{v}_1, \dots, \mathbf{v}_m \}, \ \hat{\mathbf{x}}_{\mathcal{LM}_i}^W, \ \Sigma_{\mathcal{LM}_i}^W \right\}, \tag{9}$$

where each local submap  $\mathcal{LM}_i$  contains a set of sequential sensor scans over a finite horizon time  $\Delta T_{\mathcal{LM}}$ . Within this

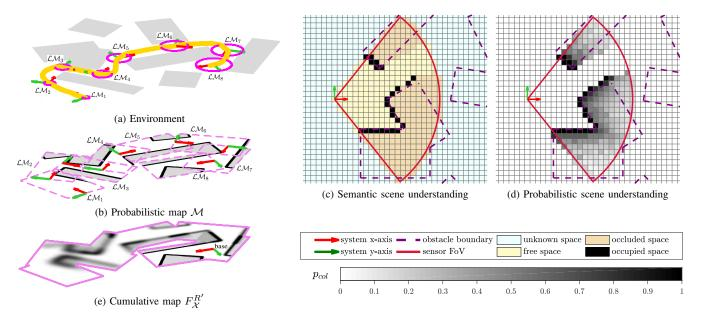


Fig. 2: Online mapping of the environment suitable for motion planning under uncertainty. (a) As the robot navigates through an unknown environment, (b) it builds a probabilistic map  $\mathcal{M}$  which represents the surroundings as a set of local maps. Each local map is uncertain (magenta ellipses in (a)) with respect to the global frame. (c-d) Each local map is encoded as an occupancy grid map, which is build from a set of sequential sensors scans over a finite horizon time. (e) All local maps are fused into a cumulative map representation  $F_{\mathcal{X}}^{R'}$  taking into account the relative uncertainty of each local map with respect to the predicted planning frame R'. Note: our mapping suits 3D scenes too; illustrations in 2D for visualisation purposes only.

time period, all point coordinates  $\mathbf{v}$  of the sensed environment are registered into the active submap  $\mathcal{LM}_n$ . The coordinate frame of  $\mathcal{LM}_n$  is defined in a global frame W by its estimated state  $\mathbf{x}_{\mathcal{LM}_n}^W \sim \mathcal{N}(\hat{\mathbf{x}}_{\mathcal{LM}_n}^W, \Sigma_{\mathcal{LM}_n}^W)$ . Importantly, such local registration assumes null uncertainty on observations, i.e.,  $\Sigma_{\mathbf{v}}^{\mathcal{LM}_n} = \mathbf{0} \ \forall \ \mathbf{v} \in \mathcal{LM}_n$ . A new local submap  $\mathcal{LM}_{n+1}$  is initiated every  $\Delta T_{\mathcal{LM}}$  such that the accumulated localisation error within the active local submap  $\mathcal{LM}_n$  is low. In other words, the local mapping time horizon  $\Delta T_{\mathcal{LM}}$  must be defined such that it always maintains the robot pose uncertainty  $\Sigma_R^{\mathcal{LM}_n}$  within the active local map  $\mathcal{LM}_n$  negligible.

The coordinate system of a new local submap  $\mathcal{L}\mathcal{M}_{n+1}$  is defined at the robot state estimate when  $\mathcal{L}\mathcal{M}_{n+1}$  is initiated, i.e.,  $\mathbf{x}_{\mathcal{L}\mathcal{M}_{n+1}}^W = \mathbf{x}_R^W$ . It is assumed that the robot starts building  $\mathcal{L}\mathcal{M}_{n+1}$  as soon as it finishes the  $\mathcal{L}\mathcal{M}_n$ . Therefore, the robot state at the end of  $\mathcal{L}\mathcal{M}_n$  (defined as the last global robot state when building  $\mathcal{L}\mathcal{M}_n$ ) is the same as the global robot start state of  $\mathcal{L}\mathcal{M}_{n+1}$ . For simplicity, the origin of the global map W is chosen to be the same as the coordinate frame of the first local submap  $\mathcal{L}\mathcal{M}_1$ , i.e., the robot's initial state.

Figure 2 illustrates the concept of using local submaps to map the incremental knowledge about the environment. Particularly, the figure depicts a robot which has been navigating in an unknown environment, while in the meantime, it has been encoding the perceived surrounding environment in a total of eight local submaps. Noteworthy, the example assumes an open-loop navigation, i.e., without localisation updates. Therefore, the first defined submaps are less uncertain with respect to the global frame W than those built at a later stage. This fact corresponds to an unbounded growth of the uncertainty on the system localisation estimate.

# B. Local Submap as Occupancy Grid Map

The assumption of null uncertainty on the robot pose within each local submap, also referred to as known robot poses, enables the representation of each local submap as an occupancy grid map. The chosen alternative to efficiently encode an occupancy grip map is via Octomaps [30]. Octomaps permits fusing range-based data into a probabilistic voxel representation, which generates an occupancy grid map with adjustable resolution. Octomaps store the information in an octree data structure, which provides fast access time while, at the same time, optimises the memory usage. All these desirable features make the undertaken mapping strategy ideal for online mapping and planning.

The probabilistic sensor fusion within an occupancy grid map is performed as an Octomap [30, 50]. This is, the probability  $P(\mathbf{v}|\mathbf{h}_{1:k})$  of a cell  $\mathbf{v}$  to be occupied given a set of sensor measurements  $\mathbf{h}_{1:k}$  is estimated as:

$$P(\mathbf{v}|\mathbf{h}_{1:k}) = \left[1 + \frac{1 - P(\mathbf{v}|\mathbf{h}_k)}{P(\mathbf{v}|\mathbf{h}_k)} \frac{1 - P(\mathbf{v}|\mathbf{h}_{1:k-1})}{P(\mathbf{v}|\mathbf{h}_{1:k-1})} \frac{1 - P(\mathbf{v})}{P(\mathbf{v})}\right]^{-1},$$
(10)

where  $P(\mathbf{v}|\mathbf{h}_k)$  is the inverse sensor model characterising the sensor used for mapping and  $P(\mathbf{v}|\mathbf{h}_{1:k-1})$  is the preceding estimate given all historical measurements. Using log-odds notation:

$$L(\cdot) = \log \left[ \frac{P(\cdot)}{1 - P(\cdot)} \right],\tag{11}$$

and under the common assumption of a uniform (non-informative) prior, i.e.,  $P(\mathbf{v}) = 0.5$ , (10) is simplified to:

$$L(\mathbf{v}|\mathbf{h}_{1:k}) = L(\mathbf{v}|\mathbf{h}_{1:k-1}) + L(\mathbf{v}|\mathbf{h}_k). \tag{12}$$

To change the state of a node  $\mathbf{v}$ , (12) requires as many observations as the ones used to define its current state. This overconfidence in the map is addressed as in [79] by using a clamping policy to ensure that the confidence in the map remains bounded:

$$L(\mathbf{v}|\mathbf{h}_{1:k}) = [L(\mathbf{v}|\mathbf{h}_{1:k})]_{l_{min}}^{l_{max}}$$

$$= \max(\min(L(\mathbf{v}|\mathbf{h}_{1:k}), l_{max}), l_{min}), \qquad (13)$$

where  $l_{min}$  and  $l_{max}$  denote lower and upper bound on logodds values. As a consequence, the model of the environment remains updatable [30].

The measurement update rules in (12)-(13) can be used with any kind of distance sensor, as long as the inverse sensor model is available. Our framework employs the extended beam-based inverse sensor model depicted in Figure 2c and Figure 2c. This model assumes: (i) that the line of sight between the sensor origin and the endpoint of a measurement does not contain any obstacle (free space), (ii) that endpoints correspond to obstacle surfaces (occupied space), and (iii) that the line continuing beyond the endpoint until the maximum sensor range is likely to be occupied by the observed obstacle (occluded space). Then, the extended ray-casting operation to update each voxel v from the sensor origin to the maximum sensor range is performed using the following log-odds inverse sensor model:

$$L(\mathbf{v}|\mathbf{h}_t) = \begin{cases} l_{free} & \text{if } \mathbf{v} \text{ is traversed by the beam,} \\ l_{occ} & \text{if } \mathbf{v} \text{ is hit by the beam,} \\ l_{ocl} & \text{if } \mathbf{v} \text{ is between the hit and sensor range,} \end{cases}$$
(14)

where  $l_{free}$  and  $l_{occ}$  are constants determined according to the sensor model, and  $l_{ocl}$  penalises occluded zones according to the decaying function:

$$l_{ocl} = \gamma^d \ l_{occ},\tag{15}$$

where for a decay rate  $\gamma \in [0,1]$ ,  $l_{ocl}$  decreases  $\gamma$  times for each unit of d, which is the distance from the measurement endpoint. This corresponds to  $l_{ocl} = l_{occ}$  for d=0, i.e., in the hit point, and to  $l_{ocl} \to 0$ , i.e., to a non-informative  $P(\mathbf{v}) = 0.5$ , as  $d \to \infty$ . The maximum expand of the occluded region is as far as the sensor range.

# C. Map Fusion and Single Point Query

An occupancy query to the current probabilistic map  $\mathcal{M}$  is done by converting the given query into multiple local queries. The occupancy probability values at each local submap can be fused together by means of the log-odds update rule in (12) with the corresponding clamping operation in (13). These operations apply because combining measurements from multiple local submaps is a similar operation as combining multiple measurement updates in a single global map [29].

Without loss of generality, assume that an occupancy query at position  $\hat{\mathbf{x}}^Y$  is performed from an uncertain coordinate frame Y with known pose estimate  $\mathbf{x}_Y^W \sim \mathcal{N}(\hat{\mathbf{x}}_Y^W, \Sigma_Y^W)$ . This global query corresponds to the multiple local log-odds occupancy queries:

$$L(\hat{\mathbf{x}}^Y) = \sum_{i=1}^{n} \left[ L_{1:i-1}(\hat{\mathbf{x}}^Y) + L_i(\mathbf{x}^{\mathcal{LM}_i}) \right]_{l_{min}}^{l_{max}},$$
(16)

where  $L_{1:i-1}(\hat{\mathbf{x}}^Y)$  is the accumulative log-odd estimate from the precedent i-1 local submaps with  $L_{1:i-1}(\hat{\mathbf{x}}^Y)=0$  for  $i=1,\ L_i(\cdot)$  implies that the log-odds lookup is done in the local submap  $\mathcal{LM}_i$ , and  $\mathbf{x}^{\mathcal{LM}_i} \sim \mathcal{N}(\hat{\mathbf{x}}^{\mathcal{LM}_i}, \Sigma_Y^{\mathcal{LM}_i})$  corresponds to  $\hat{\mathbf{x}}^Y$  in local coordinates.  $\mathbf{x}^{\mathcal{LM}_i}$  is calculated via the linear estimation of known spatial relationships:

$$\mathbf{x}^{\mathcal{L}\mathcal{M}_i} = \ominus \mathbf{x}_{\mathcal{L}\mathcal{M}_i}^W \oplus \left(\mathbf{x}_Y^W \oplus \mathbf{x}^Y\right),\tag{17}$$

where  $\oplus$  denotes the compounding operation and  $\ominus$  corresponds to its inverse relation, as commonly used to simplify notation when calculating spatial transformations (see Appendix B for a brief introduction and [70] for a full review).

Given that  $\hat{\mathbf{x}}^Y$  in local coordinates follows a probabilistic distribution, the local occupancy query  $L_i(\mathbf{x}^{\mathcal{LM}_i})$  is:

$$P_{i}(\mathbf{x}^{\mathcal{L}\mathcal{M}_{i}}) = \sum_{\mathbf{v} \in \mathcal{L}\mathcal{M}_{i}} P(\mathbf{v}) \, \mathcal{N}(\mathbf{v} \mid \hat{\mathbf{x}}^{\mathcal{L}\mathcal{M}_{i}}, \Sigma_{Y}^{\mathcal{L}\mathcal{M}_{i}}), \tag{18}$$

where  $\mathbf{v}$  represents the set of voxels in submap  $\mathcal{LM}_i$  and  $P_i(\mathbf{x}^{\mathcal{LM}_i})$  can be described in log-odds  $L_i(\mathbf{x}^{\mathcal{LM}_i})$  notation via the log-odds transform.

# D. Computation of the Cumulative Map $F_{\mathcal{X}}^{R'}$

The previous section provides a strategy to query the occupancy probability  $P(\mathbf{x})$  of a single point coordinate  $\mathbf{x} \in \mathcal{X}$ . Our previous work [55] demonstrated that this approach is suitable for the requirements of an online planner under probabilistic constraints. However, bearing in mind that each planning cycle requires numerous queries of  $P(\mathbf{x})$  involving different  $\mathbf{x}$ , the overall planner performance can be enhanced by computing the map fusion before the planning time budget starts.

The probabilistic map fusion over all state space  $\mathcal{X}$  is described by the cumulative distribution  $F_{\mathcal{X}}$  over the local density distributions of the sensed environment<sup>3</sup>. In particular for the online planning problem, it is of interest to fuse the map information with respect to the predicted planning frame R', such that the cumulative map  $F_{\mathcal{X}}^{R'}$  reflects the relative uncertainty between the current environment awareness and the planning frame R'. Figure 2e illustrates the extraction of  $F_{\mathcal{X}}^{R'}$  from a set of local maps. Computing  $F_{\mathcal{X}}^{R'}$  implies that the computational requirements of retrieving  $P(\mathbf{x}^{R'})$  during planning time are reduced to those of a look-up table in the cumulative map  $F_{\mathcal{X}}^{R'}$ .

Subject to the log-odds transformation,  $F_{\mathcal{X}}^{R'}$  is computed by rewriting (16)-(18) as:

$$L(\hat{\mathcal{X}}^{R'}) = \sum_{i=1}^{n} \left[ L_{1:i-1}(\hat{\mathcal{X}}^{R'}) + L_i(\mathcal{X}^{\mathcal{LM}_i}) \right]_{l_{min}}^{l_{max}}, \quad (19)$$

where  $L_{1:i-1}(\hat{\mathcal{X}}^{R'})$  is the accumulative log-odd estimate from the precedent i-1 local submaps with  $L_{1:i-1}(\hat{\mathcal{X}}^{R'})=0$  for  $i=1,L_i(\cdot)$  is the log-odds lookup done in the local occupancy

<sup>3</sup>Only those voxels describing the known environment, i.e., free, occluded and occupied space, are considered in the computation of  $F_{\mathcal{X}}$ . Considering the unknown space with its  $P(\mathbf{v}) = 0.5$  in the computations would lead to a cumulative map with misleadingly over-estimating occupancy probabilities.

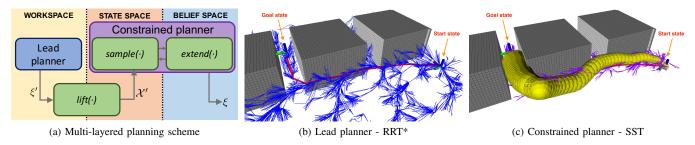


Fig. 3: Multi-layered motion planning framework: the lead planner shown in blue in (b) computes a geometric lead  $\xi'$  (red path) to guide the search space  $\mathcal{X}'$  of the constrained planner shown in magenta in (c). The resulting trajectory  $\xi$  with its uncertainty (yellow funnel) satisfies kinodynamic and probabilistic safety constraints.

submap  $\mathcal{LM}_i$ , and  $\mathcal{X}^{\mathcal{LM}_i} \sim \mathcal{N}(\hat{\mathcal{X}}^{\mathcal{LM}_i}, \Sigma_{R'}^{\mathcal{LM}_i})$  corresponds to the state space  $\hat{\mathcal{X}}^{R'}$  in local coordinates defined as:

$$\mathcal{X}^{\mathcal{L}\mathcal{M}_{i}} = \ominus \mathcal{X}^{W}_{\mathcal{L}\mathcal{M}_{i}} \oplus \left(\mathcal{X}^{W}_{R'} \oplus \mathcal{X}^{R'}\right). \tag{20}$$

Then, the occupancy probability  $L_i(\mathcal{X}^{\mathcal{LM}_i})$  at  $\mathcal{LM}_i$  for all  $\mathbf{x} \in X^{\mathcal{LM}_i}$  is computed as:

$$P_{i}(\mathcal{X}^{\mathcal{L}\mathcal{M}_{i}}) = \sum_{\mathbf{v} \in \mathcal{L}\mathcal{M}_{i}} P(\mathbf{v}) \,\mathcal{N}(\mathbf{v} \mid \hat{\mathbf{x}}, \Sigma_{R'}^{\mathcal{L}\mathcal{M}_{i}}) \,\forall \, \mathbf{x} \in \mathcal{X}^{\mathcal{L}\mathcal{M}_{i}}$$
$$= \mathcal{L}\mathcal{M}_{i} \otimes \mathcal{K}_{\alpha} \Big( \Sigma_{R'}^{\mathcal{L}\mathcal{M}_{i}} \Big)$$
(21)

where  $\mathbf{v}$  represents the set of voxels in submap  $\mathcal{LM}_i$ ,  $\mathcal{K}_{\alpha}(\cdot)$  with confidence level  $\alpha=1$  is a kernel representing the discrete version of a Gaussian distribution over the entire span of the local submap  $\mathcal{LM}_i$  (see Appendix C).  $\otimes$  is the correlation operator, i.e., a sliding inner product, and  $P_i(\mathcal{X}^{\mathcal{LM}_i})$  can be described in log-odds  $L_i(\mathcal{X}^{\mathcal{LM}_i})$  via the log-odds transform.

Interestingly, the underlying computation of  $F_{\mathcal{X}}^{R'}$  is the correlation operator  $\otimes$ , a common technique for which there exist efficient implementations. On top of that, the independence between local submaps allows parallelising (21) for each  $\mathcal{LM}_i$  in different threads. Ideally, this process could be scheduled such that  $F_{\mathcal{X}}^{R'}$  is ready before the planning time budget starts.

# VI. MULTI-LAYERED MOTION PLANNING UNDER ENVIRONMENT AND MOTION UNCERTAINTY

The planning problem defined in Section III-D has three main requirements: (a) to consider the vehicle's motion constraints, (b) to validate probabilistic constraints in face of uncertainties, and (c) to meet online computation limitations. Our previous approach successfully addressed all these requirements formulating a single-layered sampling-based planning strategy in the belief space [55]. The planner in question (i) samples feasible states in the system's state space, and (ii) extends and validates the tree of motions in the belief space. This approach proved to be suitable for solving online motion planning problems in challenging real-world scenarios, but its applicability was limited to low-dimensional planning problems given the huge search space and the computational burden of all considered constraints.

As discussed in Section II, multi-layered planning strategies enable online planning in high-dimensional spaces. This

motivates the use of such an idea to extend our framework's capabilities to suit the planning requirements of a larger group of robotic systems and environments. Principally, the extended planning strategy employs a multi-layered planning scheme (see Section VI-A) to overcome the aforementioned scalability issues. Such a strategy allows deferring the computation of kinematic constraints (see Section VI-B) and probabilistic constraints (see Section VI-C) after identifying some subregions of the system's state space that potentially contain a solution to the planning problem.

## A. Multi-layered Motion Planning

The capabilities of our previous planner (hereinafter referred to as the constrained planner) are extended to deal with problems of higher dimensionality by means of a multi-layered planning strategy. As schematised in Figure 3, the proposed strategy adopts a sequential two layered planning scheme consisting of a **lead planner** and the **constrained planner**. The lead planner seeks to determine a subregion  $\mathcal{X}' \subset \mathcal{X}$  of the entire state space that eases, and consequently speeds up, the search of the final trajectory  $\xi$  which accounts for all considered constraints (see Section III-D). To this aim, the multi-layered scheme is designed as following:

- **Lead planner:** employs the RRT\* to rapidly find a path in the workspace  $\mathcal{W}$ . The computed lead path is a nearly optimal geometric solution  $\xi' \in \mathcal{W}$  used to determine  $\mathcal{X}'$  via the lifting operator  $lift: \mathcal{W} \to \mathcal{X}$  detailed below.
- Constrained planner: leverages the delimited search space  $\mathcal{X}'$  and the SST in [55] to rapidly compute the final solution  $\xi$  which meets kinodynamic (see Section VI-B) and probabilistic safety constraints (see Section VI-C).

Although the planners within the multi-layered planning scheme could be different, the selection above suits the online requirements of our framework. This is, the framework's overall planning time  $\Delta T_{MP}$  is divided as  $\Delta T_{MP} = \Delta T_L + \Delta T_C$ , where  $\Delta T_L$  and  $\Delta T_C$  are the time budgets allocated to the lead and constrained planners, respectively. Then, given our selection of planners, the assignment of time budgets allows  $\Delta T_L \ll \Delta T_C$  as (i) the lead planner is adept at providing quickly a suitable lead path, such that (ii) the constrained planner has at its disposal most of the time budget

 $\Delta T_L \approx \Delta T_{MP}$  to refine the final trajectory which accounts for all the considered constraints.

Given our selection of planners and their operational space, the designed multi-layered planning scheme requires the lifting  $lift: \mathcal{W} \to \mathcal{X}$ . A common  $lift(\cdot)$  strategy is to define  $\mathcal{X}'$  as a tube around  $\xi'$  with radius d for the geometric components of the state space, whereas the non-geometric components are left unbounded, e.g., [56, 57, 76]. The performance of this approach, however, is susceptible to the parametrisation of d; tight search spaces, i.e., small radius d, promote final solutions with lower cost than those obtained with bigger radius d. On top of that, relying on a fixed d requires hand-tuning such parameter to ensure that the final solution lies within  $\mathcal{X}'$ ; if  $\mathcal{X}'$  does not contain the final solution, the planner will lack probabilistic completeness. Adjusting d to ensure probabilistic completeness would prove to be a cumbersome task since the type of environment and planning constraints, among many other factors, should be taken into account.

Differently from other multi-layered planning schemes in the literature, ours uses a method of information interchange between planners that maintains the completeness and asymptotic optimality properties of the constrained planner when used in a standalone fashion [55]. This work builds on the idea of sampling around a lead path to present alternative definitions of  $\mathcal{X}'$  via the  $lift(\cdot)$  operator. In particular, the designed multi-layered planner exploits a mixture of samplers to trade-off the low-cost trajectories found when sampling around a lead path and the probabilistic completeness of uniform sampling. This manuscript proposes two mixture of sampling techniques:

- Bias to rigid  $\mathcal{X}'$ : given a fixed radius d, the planner samples uniformly in  $\mathcal{X}'$  with probability p and uniformly over the space with probability 1 p.
- Adaptive X': the planner adjusts d within the range of a strictly guided sampling to a uniform search. Adjusting d can be conducted via some heuristics or as an optimisation problem subject to a cost function.

The performance of both approaches in comparison to a rigid  $\mathcal{X}'$  strategy is discussed in Section VII-B. Noteworthy, any of the two presented mixture of sampling strategies ensures probabilistic completeness of the overall multi-layered scheme. As an extreme example, let us consider the scenario depicted in Figure 4c-4d, where the lead planner finds an asymptotically optimal solution through the farthest (most left) corridor. However, according to the probabilistic safety constraints defined in Section VI-C, such a corridor does not offer any safe passage. Despite the initial bias towards this unsuitable  $\mathcal{X}'$ , a mixture of sampling strategies, as the ones introduced in this section, permits finding a solution if one exists provided enough time, thus ensuring probabilistic completeness guarantees.

# B. Planning Under Motion Constraints

The system's motion capabilities are considered in the constrained planner by expanding a tree with the system's motion model (2)-(3). In particular, the constrained planner employs the SST algorithm [41] to build a tree in the belief

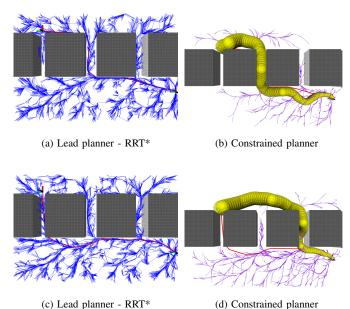


Fig. 4: Probabilistic completeness of the proposed multilayered planning scheme with adaptive lead, which (a-b) promotes finding the final solution in the neighbourhood of the asymptotically optimal lead  $\xi'$  (red), while it (c-d) preserves completeness guarantees even when the lead  $\xi'$  transverses a corridor which does not offer a probabilistic safe passage.

space with state beliefs  $x \sim b = \mathcal{N}(\hat{x}, \Sigma_x)$  as nodes. The tree expansion is based on two procedures:  $sample(\cdot)$  and  $extend(\cdot)$ , which are conducted in the state and belief space, respectively (see Figure 3a). That is,  $sample(\cdot)$  draws a random state  $x_{rand} \in \mathcal{X}'$ , where  $\mathcal{X}'$  is a subregion of  $\mathcal{X}$  as defined in Section VI-A. The planner then selects a node from the tree to attempt connecting to the randomly sampled state  $x_{rand}$ . Such a selection is conducted via nearest neighbour in the state space using Euclidean metric. The selected node  $x_{near}$  has a probabilistic representation in the belief space, i.e.,  $x_{near}$  is better described as  $x_{near} \sim b_{near} = \mathcal{N}(\hat{x}_{near}, \Sigma_{x_{near}})$ . Then, from this belief, the  $extend(\cdot)$  procedure expands the tree in the belief space by evolving the system's motion model (2)-(3) with a randomly sampled control input  $\mathbf{u} \in \mathcal{U}$ . This expansion is done for a random period of time  $T_{prop}$ . Since the considered motion model includes the system's uncertainty, each obtained belief (tree node) corresponds to a vehicle's state with its associated uncertainty (see Figure 5).

# C. Planning Under Probabilistic Constraints

In our approach, the environment awareness relative to the current robot state is represented as a cumulative distribution on a discrete support  $F_{\mathcal{X}}^{R'}$  (see Section V). As discussed previously, this representation of the environment favours efficiency for online mapping and planning applications. In fact, we leverage such encoding to guarantee

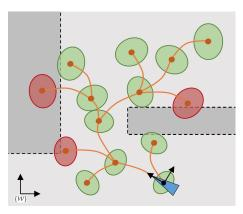


Fig. 5: Tree expansion under motion and probabilistic constraints. The state beliefs (nodes) of the tree are obtained by considering the motion capabilities. The ellipses surrounding the states represent their uncertainty, where green corresponds to those states satisfying the probabilistic safety constraints, and red those that do not.

 $1 - p_{\text{collision}}(b, \mathcal{M}) \ge p_{\text{safe}}$  for each belief b of the tree as:

$$1 - \left(p_{\text{collision},\alpha}(b, F_{\mathcal{X}}^{R'}) + (1 - \alpha)\right) \ge p_{\text{safe}} \qquad (22)$$

$$\alpha - p_{\text{collision},\alpha}(b, F_{\mathcal{X}}^{R'}) \ge p_{\text{safe}}$$
 (23)

where  $\alpha$  is the confidence level on the computation of  $p_{\text{collision},\alpha}(\cdot) \in [0, \ \alpha]$ . In other words,  $p_{\text{collision},\alpha}(\cdot)$  does not cover a  $(1-\alpha)$  span of the belief b over the state space. Therefore, it is assumed that the remaining  $(1-\alpha)$  is in collision to ensure probabilistic guarantees on the collision checking decision. All in all, this method can be exploited to trade a constant conservatism  $\alpha$  in favour of performance.

Then, the probability of collision of a robot centred belief  $b^{R'} \sim \mathcal{N}(\hat{b}^{R'}, \Sigma_b^{R'})$  with the environment is calculated as:

$$p_{\text{collision},\alpha}(b^{R'}, F_{\mathcal{X}}^{R'}) = \left\langle \mathcal{K}_{\alpha} \left( \Sigma_{b}^{R'} \right), F_{\mathcal{X}}^{R'} \right\rangle_{F}$$
$$= \text{vec} \left( \mathcal{K}_{\alpha} \left( \Sigma_{b}^{R'} \right) \right)^{T} \text{vec} \left( F_{\mathcal{X}}^{R'} \right) \quad (24)$$

where  $\langle \cdot, \cdot \rangle_F$  is the Frobenius inner product of the overlapping region between the  $\hat{b}^{R'}$ -centred discrete state belief  $\mathcal{K}_{\alpha}\left(\Sigma_{b_k}^{R'}\right)$  (see Appendix C) and the cumulative environment awareness  $F_{\mathcal{X}}^{R'}$ . The Frobenius inner product is an efficient operation via matrix vectorisation.

The overall proposed multi-layered planner leads to the exploration tree depicted in Figure 5, whose edges account for the vehicle's kinodynamic capabilities and whose nodes are probabilistically safe subject to the system's localisation, motion and environment uncertainties. Additionally, the expansion of the tree is also subject to states not leading to an inevitable collision, i.e., a state must allow for the vehicle to make a full stop before colliding.

# VII. EXPERIMENTAL EVALUATION

The proposed framework has been implemented in ROS and uses the facilities provided by Octomap [30] and the OMPL [72] as the core building block of the proposed mapping and planning strategies, respectively. This implementation

is used to evaluate thoroughly the different proposed features and the framework as a whole. This section reports the results of such analysis in an incremental fashion. First, Section VII-A presents a discussion on the capabilities of our framework's precedent version in simulated and real-world scenarios. Then, Section VII-B and Section VII-C report the performance of the key components of the newly proposed framework, i.e., the multi-layered scheme and the probabilistic collision checking. The potential of these components is individually evaluated against closely related state-of-the-art approaches. Finally, in Section VII-D, the capabilities of the new framework are demonstrated in a challenging scenario.

# A. Navigation in Unknown 2D Environments

An early version of the work presented in this manuscript has appeared before [55]. This consisted of a simpler framework that evaluated all uncertainties on-the-fly (in contrast to the proposed cumulative map encoding) while exploring the belief space via a single-layered planner (in contrast to the proposed multi-layered guided exploration). As reported next, our precedent work proved to be suitable for safe robot navigation, but its computational requirements limited its applicability to low-dimensional spaces.

The precedent framework has been deployed on the Sparus II *autonomous underwater vehicle* (AUV) (see Figure 6), a nonholonomic torpedo-shaped vehicle with hovering capabilities [10]. To meet the limitations of our precedent work, the AUV is limited to operate at a constant depth, i.e., in SE(2). Under these conditions, the motion model of the Sparus II can be approximated by a unicycle system as detailed in Appendix A-A. The AUV is equipped with a *mechanical scanned imaging sonar* (MSIS) to perceive the surroundings and incrementally map the environment. We use the default parameters in [30] of  $l_{free} = -0.4$  ( $P(\mathbf{v}) = 0.4$ ),  $l_{occ} = 0.85$  ( $P(\mathbf{v}) = 0.7$ ),  $l_{min} = -2$  ( $P(\mathbf{v}) = 0.12$ ) and  $l_{max} = 3.5$  ( $P(\mathbf{v}) = 0.97$ ). The decay rate in (15) is set to  $\gamma = 0.8$ . The framework's planning time is set to  $\Delta T_{MP} = 1.5s$ .

The test-bed to evaluate the precedent framework consists of two environments located in Sant Feliu de Guíxols (Spain): (a) breakwater structure that is composed of a series of concrete blocks (14.5m long by 12m width), which are separated by four-metre gaps (Figure 7a and Figure 7b), and (b) rocky formations that create an underwater canyon of 28m long (Figure 8a and Figure 8b). Using these environments, two experiments are reported: (i) evaluation of the overall performance of the framework in the *underwater simulator* (UWSim) [65] and (ii) validation of the framework in real in-



Fig. 6: Sparus II AUV, a nonholonomic vehicle.

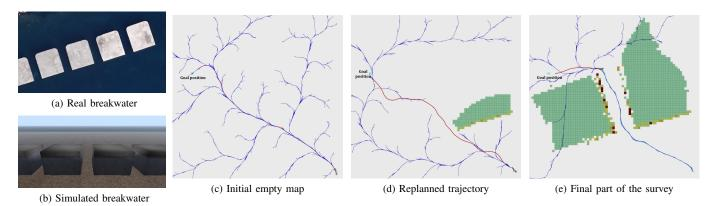


Fig. 7: Incrementally mapping and planning in the undiscovered breakwater structure scenario. (c) Initial state of the Sparus II AUV in the unknown environment with the initially found trajectory (red). (d) Anytime the trajectory is invalidated, a new collision-free trajectory is computed. (e) After some iterations, the robot gets out of the four-metre gap between blocks.

water trials. Experiment (i) is conducted in both environments, while experiment (ii) is uniquely tested in the real breakwater structure scenario.

1) Simulated trials: the framework is exhaustively tested in the simulated breakwater structure and canyon scenarios with 20 attempts per scenario (total of 40 trials).

In the breakwater structrure, 19 start-to-goal queries are successfully solved. Among those successful experiments, the robot achieved the goal region  $\mathcal{B}_{\text{goal}}$  by crossing through the first four-metre gap in 17 occasions, while in the remaining two trials, the planner found a less optimal trajectory through the second four-metre passage. Figure 7 depicts the mission execution in one of those trials. In the initial part of the mission, as the environment is completely undiscovered, the computed trajectory goes straight to the goal (Figure 7c). As soon as the trajectory gets invalidated, a new collision-free trajectory is computed (Figure 7d). After some mapping-planning iterations, the robot gets out of the four-metre gap between two blocks (Figure 7e). In average, the computed trajectories towards the goal have a length of approximately 45.2m and are completed in 2'21''.

All 20 start-to-goal queries in the simulated canyon scenario are successfully solved. The higher success rate with respect to the previous experiment is given by the nature of the environment; this scenario involves less abrupt manoeuvres and the passage is wider, more than twice larger though. Figure 8d depicts one of the trajectories calculated through the narrow passage of the canyon. In average, the calculated trajectories towards the goal have a length of approximately 58.4m and are completed in 2'59''.

2) Real-world trials: in-water experiments are conducted in the real breakwater structure located in Sant Feliu de Guíxols (Spain). Similar to the simulated trials, the robot is required to solve a start-to-goal-query to reach a goal region  $\mathcal{B}_{\text{goal}}$  located on the opposite side of the structure, which can only be achieved by navigating through any of the narrow fourmetre gaps. A total of five start-to-goal queries are attempted. During those autonomous missions, the vehicle is connected to a wireless access point buoy for monitoring purposes; all components of the framework run on the robot to prove the

framework's suitability for real-world robots with limited onboard computation power.

In all five trials, the framework was successful in finding and driving the Sparus II AUV towards the desired goal region  $\mathcal{B}_{goal}$  through one of the narrow gaps in the breakwater structure<sup>4</sup>. In four trials the trajectory was found through the first corridor, while in the other trial the robot went through the second gap. Figure 9 depicts Sparus II in one of those in-water trials and the trajectory calculated towards the goal,

<sup>4</sup>A complete sea-trial through the real breakwater structure can be seen in: https://youtu.be/dTejsNqNC00.



Fig. 8: Incrementally mapping and planning in the undiscovered canyon scenario.

which has a length of 57.9m and took 3'07''.

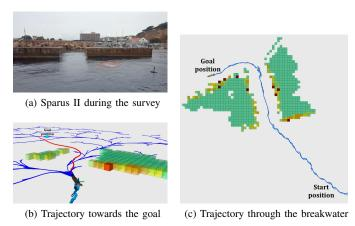


Fig. 9: Sparus II AUV guided by the proposed uncertainty-based framework to solve a start-to-goal query in an undiscovered environment.

# B. Multi-layered Planning Scheme

The multi-layered planning scheme presented in Section VI-A is one of the key features allowing to overcome the scalability issues of our previous single-layered planner [55]. Nonetheless, differently from current multi-layered approaches which rely on rigid definitions of the search space  $\mathcal{X}'$  (rigid- $\mathcal{X}'$ ), this manuscript explores two alternative definitions of  $\mathcal{X}'$  (biased- $\mathcal{X}'$  and adaptive- $\mathcal{X}'$ ) based on a mixture of sampling experts. This section reports the performance of these four strategies in the following belief space planning problem: reaching the state between the blocks in Figure 10 while satisfying kinodynamic and probabilistic safety constraints subject to a  $p_{\text{safe}} = 0.99$  minimum safety probability bound. In this evaluation, the entire 3D environment is considered to be known in advance and the system dynamics are approximated as described in Appendix A-B.

The four methods (single-layered planner (SLP) and multi-layered planner (MLP) with rigid- $\mathcal{X}'$ , biased- $\mathcal{X}'$  and adaptive- $\mathcal{X}'$ ) are evaluated for their ability to quickly find a solution and for the cost of the resulting trajectory. The given total planning time budget is set at  $\Delta T_{MP} = 1.5s$  to emulate online planning requirements, which is distributed

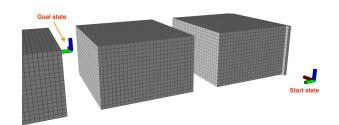


Fig. 10: Planning problem to assess the proposed multi-layered scheme with adaptive  $\mathcal{X}'$  in comparison to other state-of-the-art approaches. The problem is defined in the belief space for a SE(3) system operating in a 3D workspace. The minimum safety bound is set to  $p_{\text{safe}}=0.99$ .

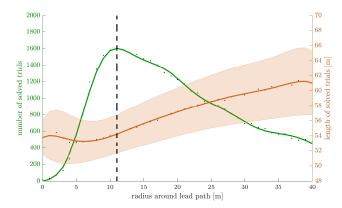


Fig. 11: Performance of the multi-layer planning scheme with a rigid- $\mathcal{X}'$ , i.e., fixed radius around the geometric lead path.

as  $\Delta T_L = 0.3s$  and  $\Delta T_C = 1.2s$  for the three multi-layered schemes. With this setup, each planner attempts to solve the defined planning problem a total of 2,000 times.

Figure 11 depicts the number of successfully solved trials and the resulting trajectory length when considering a rigid- $\mathcal{X}'$  lead with radius parameterisations  $d \in [0, 40]m$ . While d = 0m strictly limits the search space to those states on the lead path, d=40m spans the search over all state space of the defined planning problem, therefore resembling uniform sampling. As it can be observed, small search spaces (small d) endanger the planner's ability to find a solution with limited time. However, when a trajectory is found, the resulting cost is lower than those solutions found with wider  $\mathcal{X}'$  leads. Instead, these wide search spaces (big d) make the planner struggle at solving most of the planning problems due to the search space extent. In between these two extremes, a suitable parameterisation with d = 12m (dashed lines) enables solving most of the trials to the planning problem while providing a trajectory with low length cost. Nevertheless, there are not efficient means of defining the optimal d in advance since it is dependant on the planning problem and environment characteristics. Therefore,

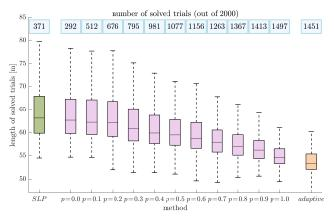


Fig. 12: Performance of (i) our precedent single-layered planning (SLP) scheme (green) and the newly proposed multi-layered scheme when considering (ii) a fixed lead with different bias p (magenta, with best radius as found in Figure 11), or (iii) an adaptive lead as defined in Figure 13 (orange).

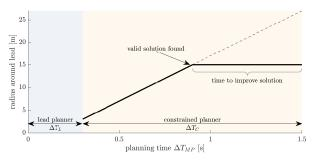


Fig. 13: Two layered planning scheme proposed in this work. After computing a lead path, the constrained planner leverages an adaptive  $\mathcal{X}'$  strategy to initially promote solutions with low cost (small d) before ensuring probabilistic completeness by sampling the entire space  $(d \to \infty)$ . Once a solution is found,  $\mathcal{X}'$  is fixed to let the constrained planner refine the found solution until the completion of the planning time  $\Delta T_{MP}$ .

a rigid- $\mathcal{X}'$  strategy is not suitable for applications which lack of a fully prior informative representation of the environment. Moreover, too restrictive guided searches can endanger the completeness guarantees of the planner.

The performance of those approaches which guarantee completeness, i.e., the single-layered planner (SLP) (green) and multi-layered planner (MLP) with biased- $\mathcal{X}'$  (magenta) and adaptive- $\mathcal{X}'$  (orange) strategies, is depicted in Figure 12. In particular, biased- $\mathcal{X}'$  is parametrised with radius d=12m (best lead definition according to experimentation in Figure 11) and analysed for different  $p\in[0,1]$ , whereas adaptive- $\mathcal{X}'$  is defined as shown in Figure 13, i.e., with an initial radius d=3m which increases at a rate of 20m/s. Intuitively, adaptive- $\mathcal{X}'$  adjusts d from a strictly guided search to uniform sampling, i.e., as  $t\to\infty$ ,  $d\to\infty$ , i.e.,  $\mathcal{X}'\to\mathcal{X}$ .

As it can be observed in Figure 12, our precedent single-layered planning scheme struggles at finding a solution on most of the trials; sampling uniformly the entire high-dimensional belief space requires more time to find a solution than the affordable time budget in online applications. Slightly worse performance is obtained when using a multi-layered scheme with biased- $\mathcal{X}'$  and p=0 because it still uses uniform sampling but with a portion of the total planning time budget. However, as  $p \to 1$ , i.e., the planner is more guided to the lead  $\mathcal{X}'$  (whose optimal radius has been determined empirically in Figure 11), the performance of the planner increases, in both number of solved trials and length of the final solution. Interestingly, the proposed adaptive sampling method endows the framework with a competitive success rate and solution length to that obtained when hand-defining the optimal radius.

#### C. Probabilistic Collision Checking

Sampling-based planners must be able to analyse the validity of a certain state accurately and efficiently. While accuracy is relevant to avoid discarding regions of the state space which in fact are collision-free, efficiency allows for more space exploration given a limited time budget. However, accurate calculations jeopardise the ability to validate a state rapidly, specially when accounting for uncertainty. In this regard,

	Minimum value	Maximum value	Discretisation step
$n_o$	0	600	100
$p_{\mathrm{safe}}$	0.5	1.0	0.05
$\sigma_x$	0	5.0	0.5

TABLE II: Parametrisation for the comparison of probabilistic collision checking methods.

chance constraints formulations [9, 46] offer an interesting accuracy-efficiency trade-off which has proven to be suitable for many motion planning problems in the last decade (see Section II). In fact, chance constraints formulations are still the most widely used probabilistic collision checking method among those state-of-the-art motion planning applications which account for uncertainty (e.g. [12, 71]). This motivates the use of chance constraints as the baseline reference to assess the proposed probabilistic collision checking algorithm.

The performance analysis comprises two chance constraints formulations [9, 46] and our method with four different parametrisations  $\alpha = \{0.90, 0.95, 0.99, 0.999\}$ . Each method is assessed by its accuracy and efficiency. Accuracy is computed as the ability to correctly detect that a state is valid:

$$\frac{TP}{TP + FN} \in [0, 1], \tag{25}$$

where a true positive (TP) indicates that a method's outcome matches the standard of truth<sup>5</sup>, while a false negative (FN) reflects that the method has mistakenly computed a state as invalid. TP + FN is the total number of valid states according to the standard of truth. Therefore, the higher the value of the metric in (25), the more accurate the method is. For the method's efficiency, the analysis considers the average computation time to process the state validity<sup>6</sup>. These two metrics are analysed subject to three variables relevant to motion planning problems under uncertainty: (i) number of obstacles  $n_o$  in the environment, (ii) state uncertainty  $\Sigma_{\mathbf{x}}$ , and (iii) minimum safety probability bound  $p_{\text{safe}}$ . With this setup, a problem instance is parametrised by the triplet  $\langle n_o, \sigma_x, p_{\text{safe}} \rangle$ . In total, 847 instances are retrieved according to the parametrisation span and discretisation defined in Table II.

Each problem instance is set up as follows. An environment  $\mathcal{M}$  is defined in  $\mathbb{R}^3$  with a total of  $n_o$  cubical obstacles. In order to have a computational representation of the scene suitable for each method, the environment is encoded as: (i) a set of linear constraints, where each cubical obstacle is characterised by six constraints, and (ii) a global occupancy grid map with 0.5m resolution. Then, given the known environment  $\mathcal{M}$ , each probabilistic collision checking method is required to validate, subject to  $p_{\text{safe}}$ , 10,000 beliefs  $b \sim \mathcal{N}(\hat{\mathbf{x}}, \Sigma_{\mathbf{x}})$ . The state estimate  $\hat{\mathbf{x}} \in \mathbb{R}^3$  is uniformly sampled over  $\mathcal{X}$  and the covariance  $\Sigma_{\mathbf{x}} \in \mathbb{R}^{3\times3}$  is set diagonal, i.e.,  $\Sigma_{\mathbf{x}} = \sigma_x^2 \mathbb{I}_{3\times3}$ .

The data from the 847 problem instances is depicted in Figure 14. In the interest of clarity, the corresponding discussion is divided into three parts: accuracy, efficiency and suitability.

<sup>&</sup>lt;sup>5</sup>The standard of truth is approximated by numerical integration of (6). <sup>6</sup>All experiments are performed with an Intel Core i7-7820X CPU @3.60GHz × 16 with optimised C++ implementation for all methods.

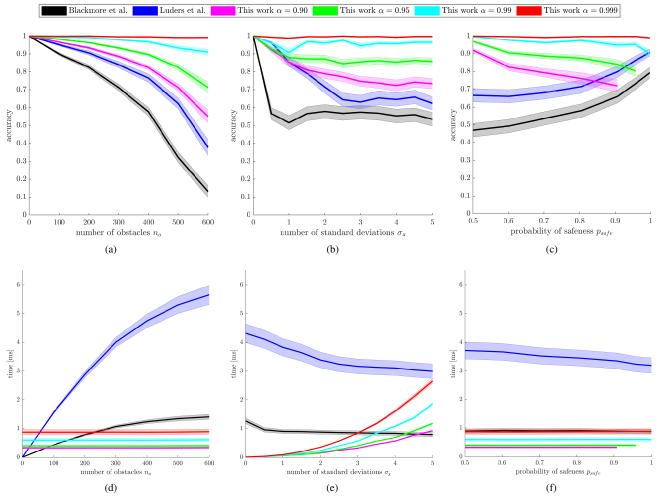


Fig. 14: Evaluation of the accuracy (first row) and performance (second row) of the chance constraints formulations [9, 46] and the proposed probabilistic collision checking method with  $\alpha = \{0.90, 0.95, 0.99, 0.999\}$ . The accuracy and performance metrics are represented subject to the number of obstacles  $n_o$  in the environment (first column), the state uncertainty  $\Sigma_{\mathbf{x}} = \sigma_x^2 \mathbb{I}_{3\times3}$  (second column), and minimum safety probability bound  $p_{\text{safe}}$  (third column). The shadowed area corresponds to the variance of the metrics. In the interest of clarity, only one tenth of the variance is displayed.

Accuracy discussion: the accuracy analysis (first row in Figure 14) depicts that the number of obstacles in the environment is the variable penalising the methods' accuracy the most. This behaviour is due to the methods' conservatism, whose relevance increases with the hardness of the motion planning problem. In other words, the more conservative a method is, the more negatively affected it is. On top of that, the conservatism of chance constraints formulations [9, 46] increases with the number of obstacles, whereas our approach accounts for a constant conservatism  $\alpha$ . This tighter bound allows our method to outperform both chance constraints formulations, even when choosing the most conservative parametrisation  $\alpha = 0.9$ . Higher values of  $\alpha$  favour accuracy at the cost of more computational expenses (see discussion below). Importantly, the confidence level  $\alpha$  of our method should always be set such that  $\alpha \geq p_{\text{safe}}$ , otherwise the constraint in (23) will never be satisfied since the analysed part of the space is not sufficient to ensure probabilistic safety. This fact is visible in Figure 14c, where for  $\alpha < p_{\text{safe}}$  our method with parametrisation  $\alpha$  is not used.

Efficiency discussion: the efficiency analysis (second row in Figure 14) reflects the expected computational complexity according to the theoretical grounds of each algorithm. This is, chance constraints strategies are fast for scenarios with few number of constraints, but their computational expenses grow linearly as the number of constraints increases. This linear correlation is influenced by the iterative nature of chance constraints, which allows to invalidate a state as soon as  $1 - p_{\text{collision}}(b, \mathcal{M}) < p_{\text{safe}}$ , i.e., without need to check all constraints. In other words, invalid states involve less time than those which are valid. Consequently, harder planning problems, i.e., those involving more obstacles, higher uncertainties or more restrictive safety guarantees, show a mild deviation towards lower computational time due to the presence of high number of invalid states. In contrast, the computational requirements of our method are uniquely influenced by the state uncertainty  $\Sigma_z$ , which determines the number of voxels to include in the calculations (see Section VI-C). This might

restrict the suitability of our approach to systems whose state uncertainty is bounded over time (see discussion below).

Suitability discussion: robotic systems operating in uncrowded environments, i.e., very few obstacles sparsely distributed in the space, might find chance constraints to be a suitable alternative. However, the accuracy and efficiency of such approaches scales poorly as the complexity of the motion planning problem increases, i.e., more crowded environments or higher uncertainties. As it can be observed in Figure 15a-15b, this behaviour endangers the ability of a planner to find a trajectory through tight apertures or narrow passages, even if one exists. If an alternative route towards the goal exists, the resulting solution will be larger than those trajectories found with less conservative approaches. Moreover, chance constraints require the representation of the environment to be a set of linear constraints, which can be prohibitively expensive to compute online, specially in applications where the environment is incrementally discovered.

In contrast, our approach trades a constant conservatism  $\alpha$  in favour of accuracy and performance. This allows to deal with crowded environments efficiently while providing higher accuracy than chance constraints methods. Therefore, as depicted in Figure 15c, our probabilistic collision checking method enables a planner to find a solution through the tight corridors where chance constraints methods are over conservatist. However, our method involves higher computation times for highly uncertain states. This limitation might be relevant for systems with unbounded uncertainty, but most robotic systems are endowed with state estimation algorithms which keep the state uncertainty bounded over time. Alternatively, the parameter  $\alpha$  can be adjusted to reduce the computation time while still guaranteeing safeness.

On the whole, the presented probabilistic collision checking approach proves to be a suitable strategy for a wide range of motion planning problems under uncertainty, even for those where chance constraints struggle at finding a solution. Moreover, our method is suitable for applications building a representation of the environment online, given that those usually exploit the efficient encoding of occupancy grid maps.

# D. Navigation in Unknown 3D Environments

The proposed framework as a whole has been deployed on a simulated quadrotor unmanned aerial vehicle (UAV) [49] equipped with a 3D Light Detection and Ranging (LIDAR). The considered environment is the Urban Stairwell scenario of the DARPA Subterranean Challenge 2019. This scenario is challenging due to its extensive workspace of approximately  $40 \times 50 \times 15$  metres and all narrow passages that must be traversed to accomplish the requested start-to-goal motion planning query. Figure 16 illustrates the Urban Stairwell scenario altogether with the defined start-to-goal query. In these experiments, the quadrotor's dynamics are approximated to those of a fixed-wing plane as described in Appendix A-B, and the surroundings are mapped online from the sensor's data at a resolution of 0.2 metres. The remaining parameters of the mapping module are as those in the experiments reported in Section VII-A. During the mission, no localisation updates are

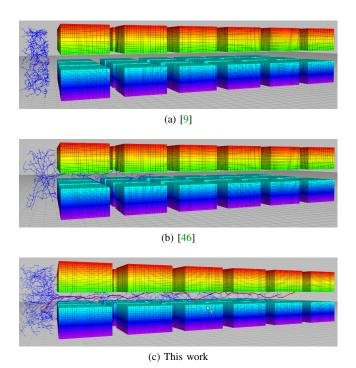


Fig. 15: Effect of conservatism in the workspace. The over conservatism of chance constraints formulations [9, 46] impedes finding a solution. Our probabilistic collision checking with a fixed conservatism  $\alpha$  succeeds on finding a trajectory which transverses the environment with a total of 36 obstacles.

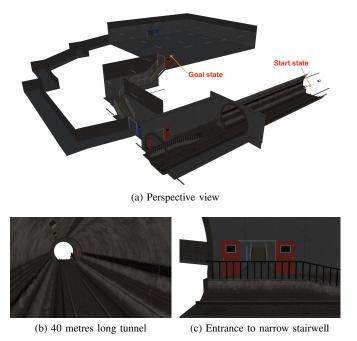


Fig. 16: Urban Stairwell scenario of the DARPA Subterranean Challenge 2019. (a) Start-to-goal query which requires traversing (b) a 40 metres long tunnel and (c) a narrow 25 metres long stairwell. Planning through the stairwell is particularly challenging due to the accumulated localisation uncertainty.

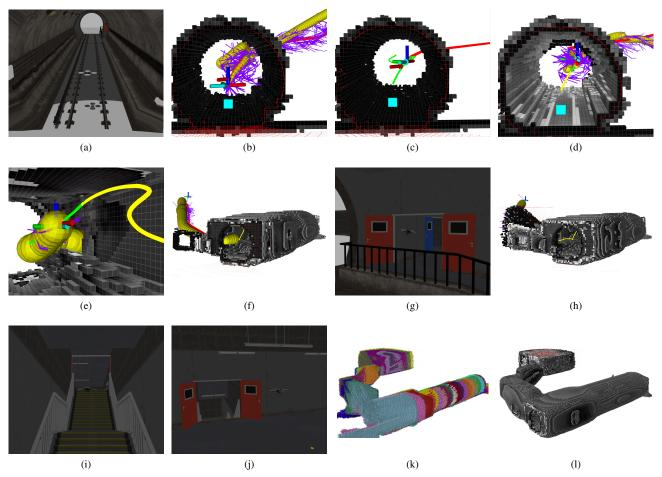


Fig. 17: Online mapping and planning through the Urban Stairwell scenario of the DARPA Subterranean Challenge 2019. (a) Initial state of the quadrotor and (b) first mapping and planning iteration: geometric path (red), kinodynamic tree satisfying the probabilistic safety guarantees  $p_{\rm safe}=0.95$  (magenta), and resulting trajectory (green) with the associated uncertainty propagation (yellow). (c) When the previous trajectory is partially invalidated due to the incremental knowledge of the surroundings, the framework finds a new trajectory towards the goal. Note that the previously observed patches of the environment become more uncertain (greyish areas) as the robot moves. (e-f) The entrance to the narrow stairwell is fully mapped and the framework successfully plans through it despite the considerable accumulated uncertainty. (g-i) As the robot moves into the stairwell, the framework continues iterating over the mapping-planning process to ensure save navigation until (j) reaching the goal region. (k) Incremental set of local maps composing the discovered environment during the mission, and (l) corresponding cumulative map  $F_{\chi}^{R'}$  (only showing those voxels  $P(\mathbf{v}) > 0.4$  for visualisation purposes).

considered to test the planner in the most adversarial conditions, i.e., large environmental and localisation uncertainties. The required probabilistic safety guarantees are  $p_{\rm safe}=0.95$  and the planning time is  $\Delta T_{MP}=1.5$  seconds, distributed as  $\Delta T_L=0.3$  seconds and  $\Delta T_C=1.2$  seconds.

Figure 17 depicts some snapshots<sup>7</sup> of the online mapping and planning procedure in the Urban Stairwell scenario of the DARPA Subterranean Challenge 2019. Noteworthy, the mesh of the Urban Stairwell scenario is composed of a total of 108,512 faces. Although these faces could be potentially approximated online from the sensor's data and used as linear constraints in [9, 46], it would imply checking for

collision against 30 times more linear constraints than those considered in Section VII-C, for which chance constraints methods already showed poor performance due to their over conservatism. Instead, our framework efficiently deals with such complex scenarios online. All in all, the proposed framework demonstrates its suitability for probabilistically safe autonomous navigation in hostile and unknown environments.

# VIII. CONCLUSION

This paper has presented a novel end-to-end framework that probabilistically guarantees the robot's safety when navigating in unexplored environments. The proposed approach is twofold: (i) incrementally maps the vehicle's surroundings to build an uncertain representation of the environment, and (ii) plans feasible trajectories (according to the robot's

<sup>&</sup>lt;sup>7</sup>A complete trial through the Urban Stairwell scenario of the DARPA Subterranean Challenge 2019 can be seen in: https://youtu.be/I5X\_QFKDpeI.

kinodynamic constraints) with probabilistic safety guarantees (according to the uncertainties in the vehicle's localisation, motion and mapping). Our proposed approach includes a multi-layered planning strategy which enables for faster exploration of the high-dimensional belief space, while preserving asymptotically optimal and completeness guarantees, and an efficient evaluation and tighter bound on the computation of the probability of collision than other uncertainty-aware planners in the literature. Overall, the framework is capable to deal with high-dimensional problems online while being suitable for systems with limited on-board computation power. Experimentation conducted in simulation shows some of the theoretical qualities of this work. Additionally, simulated and real-world trials on an AUV and a quadrotor UAV demonstrated the suitability of the framework to guarantee the robot's safety while navigating in unexplored environments and dealing with real-robots constraints.

The framework is not restricted to the presented experimental evaluation nor a specific platform. Any other mobile robot, either terrestrial, maritime or aerial system can benefit from this work. The modularity of the proposed framework allows for multiple extensions and variations. Foremost, although the experimental evaluation of the proposed framework has been conducted considering the worst-case scenario of an openloop navigation without uncertainty update, the framework can bear with periodic navigation updates. An interesting possible feature that could be added to the framework is the use of the truncation trick, i.e., to uniquely propagate the posterior of the estimation which is in no collision. However, truncating the system's belief involves approximating the posterior to a Gaussian distribution. Another possible extension is leveraging the multi-resolution encoding of Octomaps to check the compliance of the safety guarantee at different resolutions. Formulating this process as a multi-resolution kernel checking could speed up computations even further. Finally, the conducted experimentation pointed out that automatically adjusting the replanning period might be beneficial, as well as studying more intelligent methods to leverage from the lead path or even prior solutions.

#### **ACKNOWLEDGEMENTS**

The authors are grateful to Michael Mistry and Paola Ardón for all support and helpful discussions about this work.

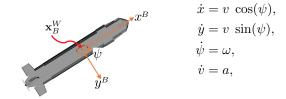
# **FUNDING**

This research has been partially supported by the School of Engineering and Physical Sciences (EPS) at Heriot-Watt University, as part of the CDT in Robotics and Autonomous Systems at Heriot-Watt University and The University of Edinburgh. Additionally, this research has been partially supported by the Scottish Informatics and Computer Science Alliance (SICSA), ORCA Hub EPSRC (EP/R026173/1) and consortium partners. Experiments in Section VII-A were conducted in the Computer Vision and Robotics Institute (VICOROB) at University of Girona with the support of the EXCELLABUST and ARCHROV projects under the grants H2020-TWINN-2015, CSA, ID: 691980 and DPI2014-57746-C3-3-R, respectively.

# APPENDIX A KINEMATIC MODELS

# A. Unicycle System

For the particular case of a torpedo-shaped *autonomous* underwater vehicle (AUV) that operates at a constant depth, i.e., in a 2D workspace  $W = \mathbb{R}^2$ , with configuration space SE(2), the vehicle's motion model can be approximated by a (second-order) unicycle system:



where x and y correspond to the Cartesian coordinates of the system with respect to a predefined reference frame,  $\psi$  is the system's orientation around the z-axis, and v is the vehicle's forward velocity,  $\omega$  is the vehicle's turning rate, and a is the acceleration. Thus, the system's state is defined as  $\mathbf{x} = (x, y, \psi, v)^T$ , and the system's control input is defined as  $\mathbf{u} = (\omega, a)^T$ .

The model above approximates the AUV's behaviour, but in underwater environment it is subject to uncertain external forces, e.g., current. To capture this uncertainty in the dynamics, the vehicle motion is modelled as a Gaussian process. The system's motion model is first linearised by using a dynamic feedback linearisation controller as presented in [15]. This technique (i) transforms the state of the closed-loop system to  $\mathbf{z} = (x, y, \dot{x}, \dot{y})^T$ , and (ii) applies a proportional derivative (PD) controller on the model to drive the system towards a desired state r. Then, the differences between the real system and the linearised closed-loop model can be approximated by a Gaussian distribution, and the closed-loop system can be represented as a Gaussian process as in (2)-(3) with states  $\mathbf{z} \in \mathcal{X} = \mathbb{R}^4$ , and controls  $\mathbf{r} \in \mathcal{U} = \mathcal{X}$ . Thus, the system state  $\mathbf{z}_k$  is best described by its probability distribution in the belief space  $\mathcal{B}$ , i.e.,  $b_k = \mathcal{N}(\hat{\mathbf{z}}_k, \Sigma_{\mathbf{z}_k})$ . The evolution of the belief is then given by the independent propagation of its mean and covariance as:

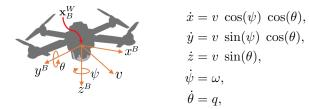
$$\hat{\mathbf{z}}_{k+1} = A\hat{\mathbf{z}}_k + B\mathbf{r}_k,\tag{26}$$

$$\Sigma_{\mathbf{z}_{k+1}} = A\Sigma_{\mathbf{z}_k}A^T + \Sigma_{\mathbf{w}},\tag{27}$$

where  $A \in \mathbb{R}^{4\times 4}$  and  $B \in \mathbb{R}^{4\times 4}$  define the closed-loop linearised equation of motion with the PD controller as in [15], and  $\Sigma_{\mathbf{w}}$  is the covariance of the noise modelling the discrepancies between (26) and the real system behaviour.

# B. Fixed-wing System

Although more complex models could be used to represent the motion capabilities of an AUV or a quadrotor *unmanned aerial vehicle* (UAV) operating in a 3D workspace  $\mathcal{W} = \mathbb{R}^3$  with configuration space SE(3), both vehicle's motion model can be approximated by a fixed-wing system:



where x, y and z correspond to the Cartesian coordinates of the system with respect to a predefined reference frame,  $\psi$  and  $\theta$  respectively define the system's orientation around the z-axis and y-axis, v is the vehicle's forward velocity, and  $\omega$  and q are the vehicle's turning rate. Thus, the system's state is defined as  $\mathbf{x} = (x, y, z, \psi, \theta)^T$ , and the system's control input is defined as  $\mathbf{u} = (v, \omega, q)^T$ .

Similar to [26], the Gaussian process describing the UAV's motion model is learnt from simulated data. The training data is extracted from the UAV's simulator producing a varied set of stationary excitations via the control input u. Relevant control inputs are selected with the above system's model to maximise information on the output system's state x.

Further discussion on methods for modelling robots with (partially) unknown dynamics as Gaussian processes is available in [34, 52].

# APPENDIX B GAUSSIAN RELATIONSHIPS

This appendix summarises the calculation of spatial relationships via the inverse and compound operators. These elemental transformations can be composed to calculate more complex spatial relationships. The interested reader may wish to consult [70] for a more thorough explanation about Gaussian relationships than the brief introduction that follows.

# A. Inverse Relationship

The inverse relationship  $\ominus$  represents the Gaussian relationship  $\mathbf{x}_i^j$  as a function of  $\mathbf{x}_i^i$  as:

$$\mathbf{x}_i^j \coloneqq \ominus \mathbf{x}_j^i. \tag{28}$$

The first-order estimate of the mean and the covariance of the compounding operation are:

$$\hat{\mathbf{x}}_i^j \approx \ominus \hat{\mathbf{x}}_i^i, \tag{29}$$

$$\Sigma_{\mathbf{x}_{i}^{j}} \approx \mathbf{J}_{\ominus} \Sigma_{\mathbf{x}_{i}^{j}} \mathbf{J}_{\ominus}^{T}, \tag{30}$$

where

$$\mathbf{J}_{\ominus} \coloneqq \frac{\partial \mathbf{x}_{i}^{j}}{\partial \mathbf{x}_{i}^{i}}.\tag{31}$$

#### B. Compound Relationship

The compounding operation  $\oplus$  computes the Gaussian relationship  $\mathbf{x}_k^i$  from two spatial relationships  $\mathbf{x}_j^i$  and  $\mathbf{x}_k^j$  which are arranged head-to-tail as:

$$\mathbf{x}_k^i \coloneqq \mathbf{x}_j^i \oplus \mathbf{x}_k^j. \tag{32}$$

The first-order estimate of the mean and the covariance of the compounding operation are:

$$\hat{\mathbf{x}}_k^i \approx \hat{\mathbf{x}}_i^i \oplus \hat{\mathbf{x}}_k^j, \tag{33}$$

$$\Sigma_{\mathbf{x}_{k}^{i}} \approx \mathbf{J}_{\oplus} \begin{bmatrix} \Sigma_{\mathbf{x}_{j}^{i}} & \Sigma_{(\mathbf{x}_{j}^{i}, \mathbf{x}_{k}^{j})} \\ \Sigma_{(\mathbf{x}_{k}^{i}, \mathbf{x}_{j}^{i})} & \Sigma_{\mathbf{x}_{k}^{i}} \end{bmatrix} \mathbf{J}_{\oplus}^{T}, \tag{34}$$

where J denotes the Jacobian, i.e., the matrix of partial derivatives:

$$\mathbf{J}_{\oplus} \coloneqq \frac{\partial \mathbf{x}_{j}^{i} \oplus \mathbf{x}_{k}^{j}}{\partial \left(\mathbf{x}_{j}^{i}, \mathbf{x}_{k}^{j}\right)} = \frac{\partial \mathbf{x}_{k}^{i}}{\partial \left(\mathbf{x}_{j}^{i}, \mathbf{x}_{k}^{j}\right)}$$
(35)

$$= \begin{bmatrix} \mathbf{J}_{1\oplus} & \mathbf{J}_{2\oplus} \end{bmatrix} = \begin{bmatrix} \frac{\partial \mathbf{x}_k^i}{\partial \mathbf{x}_j^i} & \frac{\partial \mathbf{x}_k^i}{\partial \mathbf{x}_j^i} \end{bmatrix}. \tag{36}$$

If the relationships  $\mathbf{x}_j^i$  and  $\mathbf{x}_k^j$  are independent, i.e.,  $\Sigma_{\left(\mathbf{x}_j^i,\mathbf{x}_k^j\right)}=0$ , (34) can be rewriten as:

$$\Sigma_{\mathbf{x}_{k}^{i}} \approx \mathbf{J}_{1 \oplus} \Sigma_{\mathbf{x}_{j}^{i}} \mathbf{J}_{1 \oplus}^{T} + \mathbf{J}_{2 \oplus} \Sigma_{\mathbf{x}_{k}^{j}} \mathbf{J}_{2 \oplus}^{T}$$
(37)

# APPENDIX C lpha-Kernel Construction

A Gaussian distribution  $\mathcal{N}(\hat{\mathbf{x}}, \Sigma_{\mathbf{x}})$  describing a state's belief b is continuous and extends over the entire belief space. For the required computations, b is represented on a discrete support  $\mathcal{K}_{\alpha}(\Sigma_{\mathbf{x}})$ , referred to as  $\alpha$ -kernel, with resolution b and size  $m_d$  at each dimension d as defined by:

$$m_d = 2 \operatorname{ceil}\left(\frac{t_{\alpha}\sigma_d}{h}\right) + 1$$
 (38)

where the kernel size  $m_d$  is always odd,  $\sigma_d$  is the standard deviation of  $\Sigma_{\mathbf{x}}$  along dimension d, and the critical value  $t_{\alpha}$  is computed from the desired confidence level  $\alpha \in [0,1]$  as:

$$t_{\alpha} = -\phi^{-1} \left( \frac{1}{2} (1 - \alpha) \right) \tag{39}$$

where  $\phi^{-1}(\cdot)$  denotes the quantile function of the d-dimensional Gaussian normal distribution describing the system's belief b. Table III shows some critical values  $t_{\alpha}$  according to commonly desirable confidence levels  $\alpha$  for 1D, 2D and 3D Gaussian distributions.

Noteworthy, the confidence level  $\alpha$  involves a trade-off between computational performance and accuracy. On one hand,  $\alpha$  bounds the extend of the resulting  $\mathcal{K}_{\alpha}(\cdot)$  over the belief space, thus determining the total number of voxels in the kernel and, consequently, having an impact on the computational load of the probabilistic collision checking formulated in (23). On the other hand, (23) introduces a constant conservatism  $\alpha$ , implying that  $\alpha$  must be selected such that  $\alpha > p_{\text{safe}}$ . Otherwise, the method will not find any valid state. This requirement is implicit in the probabilistic collision checking formulated in (23).

The value of each cell  $n \in \mathcal{K}_{\alpha}(\Sigma_{\mathbf{x}})$  can be drawn from the corresponding Gaussian distribution as  $h^D \mathcal{N}(\mathbf{x} \mid \hat{\mathbf{x}}, \Sigma_{\mathbf{x}})$ , where  $h^D$  is a normalising constant according to the kernel resolution h, and  $\mathbf{x}$  is the point coordinate of n referenced at  $\hat{\mathbf{x}}$ . For the particular case of a multivariate Gaussian  $\mathcal{N}(\hat{\mathbf{x}}, \Sigma_{\mathbf{x}})$ 

n-D	Confidence level $\alpha$ [%]					
	85.0	90.0	95.0	99.0	99.9	
1	1.4395	1.6449	1.9600	2.5758	3.2905	
2	1.9479	2.1460	2.4477	3.0349	3.7169	
3	2.3059	2.5003	2.7955	3.3682	4.0331	

TABLE III: Critical values  $t_{\alpha}$  computed with (39) for different confidence levels  $\alpha$  and Gaussian distribution dimensionalities.

with diagonal covariance matrix  $\Sigma_{\mathbf{x}}$ , i.e., its elements can be written as  $\Sigma_{ij} = \sigma_i^2 \mathbb{I}_{ij}$ , where  $\mathbb{I}_{ij}$  are the matrix elements of the identity matrix (so  $\mathbb{I}_{ij} = 0$  if  $i \neq j$  and  $\mathbb{I}_{ij} = 1$ ). Then, the multivariate Gaussian with diagonal  $\Sigma_{ij} = \sigma_i^2 \mathbb{I}_{ij}$  factorises into a product of univariate Gaussians as:

$$\mathcal{N}(\mathbf{x} \,|\, \hat{\mathbf{x}}, \, \Sigma_{\mathbf{x}}) = h^D \prod_{i=1}^D \mathcal{N}(\mathbf{x}_i \,|\, \hat{\mathbf{x}}, \, \sigma_{\mathbf{x}_i}^2)$$
(40)

where for any arbitrary positive definite covariance matrix  $\Sigma_{\mathbf{x}}$  the resulting distribution is normalised. The property in (40) provides a computationally efficient strategy to build any d-dimensional kernel  $\mathcal{K}(\cdot)$  from 1D Gaussian signals.

It is worth mentioning that the kernel computation can be conducted and stored offline for different kernel sizes. At running time, the planner would uniquely need to retrieve in a look-up table fashion the required kernel. Although this is an option to speed up performance of the presented probabilistic collision checking, the implementation in this work computes the kernels online.

#### REFERENCES

- A.-A. Agha-Mohammadi, S. Chakravorty, and N. M. Amato, "FIRM: Sampling-based feedback motion-planning under motion uncertainty and imperfect measurements," *The International Journal of Robotics Research*, vol. 33, no. 2, pp. 268–304, 2014.
- [2] A.-A. Agha-Mohammadi, S. Agarwal, S.-K. Kim, S. Chakravorty, and N. M. Amato, "SLAP: Simultaneous localization and planning under uncertainty via dynamic replanning in belief space," *IEEE Transactions* on Robotics, vol. 34, no. 5, pp. 1195–1214, 2018.
- [3] A.-A. Agha-Mohammadi, E. Heiden, K. Hausman, and G. Sukhatme, "Confidence-rich grid mapping," *The International Journal of Robotics Research*, vol. 38, no. 12-13, pp. 1352–1374, 2019.
- [4] A.-A. Agha-Mohammadi, K. Otsu, B. Morrell, D. D. Fan, R. Thakker, A. Santamaria-Navarro, S.-K. Kim, A. Bouman, X. Lei, J. Edlund et al., "Nebula: Quest for robotic autonomy in challenging environments; team costar at the darpa subterranean challenge," arXiv preprint arXiv:2103.11470, 2021.
- [5] R. Alterovitz, T. Siméon, and K. Y. Goldberg, "The stochastic motion roadmap: A sampling framework for planning with markov motion uncertainty." in *Robotics: Science and systems*, 2007, pp. 233–241.
- [6] F. Andert, F. Adolf, L. Goormann, and J. Dittrich, "Mapping and path planning in complex environments: An obstacle avoidance approach for an unmanned helicopter," in 2011 IEEE International Conference on Robotics and Automation. IEEE, 2011, pp. 745–750.
- [7] H. Balta, J. Bedkowski, S. Govindaraj, K. Majek, P. Musialik, D. Serrano, K. Alexis, R. Siegwart, and G. De Cubber, "Integrated data management for a fleet of search-and-rescue robots," *Journal of Field Robotics*, vol. 34, no. 3, pp. 539–582, 2017.
- [8] T. Beckers, J. Umlauft, and S. Hirche, "Stable model-based control with gaussian process regression for robot manipulators," *IFAC-PapersOnLine*, vol. 50, no. 1, pp. 3877–3884, 2017.
- [9] L. Blackmore, M. Ono, and B. C. Williams, "Chance-constrained optimal path planning with obstacles," *IEEE Transactions on Robotics*, vol. 27, no. 6, pp. 1080–1094, 2011.
- [10] M. Carreras, C. Candela, D. Ribas, N. Palomeras, L. Magí, A. Mallios, E. Vidal, È. Vidal, and P. Ridao, "Testing Sparus II AUV, an open platform for industrial, scientific and academic applications," *Instrumentation viewpoint*, no. 18, pp. 54–55, 2015.

- [11] M. Chen, S. Herbert, H. Hu, Y. Pu, J. F. Fisac, S. Bansal, S. Han, and C. J. Tomlin, "Fastrack: a modular framework for real-time motion planning and guaranteed safe tracking," *IEEE Transactions on Automatic Control*, 2021.
- [12] M. da Silva Arantes, C. F. M. Toledo, B. C. Williams, and M. Ono, "Collision-free encoding for chance-constrained nonconvex path planning," *IEEE Transactions on Robotics*, vol. 35, no. 2, pp. 433–448, 2019.
- [13] N. Dadkhah and B. Mettler, "Survey of motion planning literature in the presence of uncertainty: Considerations for uav guidance," *Journal* of *Intelligent & Robotic Systems*, vol. 65, no. 1-4, pp. 233–246, 2012.
- [14] R. De Iaco, S. L. Smith, and K. Czarnecki, "Learning a lattice planner control set for autonomous vehicles," arXiv preprint arXiv:1903.02044, 2019.
- [15] A. De Luca, G. Oriolo, and M. Vendittelli, "Stabilization of the unicycle via dynamic feedback linearization," in 6th IFAC Symp. on Robot Control, 2000, pp. 397–402.
- [16] L. E. Dubins, "On curves of minimal length with a constraint on average curvature, and with prescribed initial and terminal positions and tangents," *American Journal of Mathematics*, vol. 79, no. 3, pp. 497–516, 1957.
- [17] H. Durrant-Whyte and T. Bailey, "Simultaneous localization and mapping: part i," *IEEE robotics & automation magazine*, vol. 13, no. 2, pp. 99–110, 2006.
- [18] D. D. Fan, K. Otsu, Y. Kubo, A. Dixit, J. Burdick, and A.-A. Agha-Mohammadi, "Step: Stochastic traversability evaluation and planning for safe off-road navigation," in 2021 Robotics: Science and Systems, 2021.
- [19] P. Fankhauser, M. Bloesch, and M. Hutter, "Probabilistic terrain mapping for mobile robots with uncertain localization," *IEEE Robotics and Automation Letters*, vol. 3, no. 4, pp. 3019–3026, 2018.
- [20] E. Frazzoli, M. A. Dahleh, and E. Feron, "Maneuver-based motion planning for nonlinear systems with symmetries," *IEEE transactions on robotics*, vol. 21, no. 6, pp. 1077–1091, 2005.
- [21] D. Fridovich-Keil, S. L. Herbert, J. F. Fisac, S. Deglurkar, and C. J. Tomlin, "Planning, fast and slow: A framework for adaptive real-time safe trajectory planning," in 2018 IEEE International Conference on Robotics and Automation (ICRA). IEEE, 2018, pp. 387–394.
- [22] D. Fridovich-Keil, J. F. Fisac, and C. J. Tomlin, "Safely probabilistically complete real-time planning and exploration in unknown environments," in 2019 International Conference on Robotics and Automation (ICRA). IEEE, 2019, pp. 7470–7476.
- [23] E. Galceran, R. Campos, N. Palomeras, D. Ribas, M. Carreras, and P. Ridao, "Coverage path planning with real-time replanning and surface reconstruction for inspection of three-dimensional underwater structures using autonomous underwater vehicles," *Journal of Field Robotics*, vol. 32, no. 7, pp. 952–983, 2015.
- [24] S. Ghosh, K. Otsu, and M. Ono, "Probabilistic kinematic state estimation for motion planning of planetary rovers," in 2018 IEEE/RSJ International Conference on Intelligent Robots and Systems (IROS). IEEE, 2018, pp. 5148–5154.
- [25] K. Hauser and Y. Zhou, "Asymptotically optimal planning by feasible kinodynamic planning in a state-cost space," *IEEE Transactions on Robotics*, vol. 32, no. 6, pp. 1431–1443, 2016.
- [26] P. Hemakumara and S. Sukkarieh, "Learning uav stability and control derivatives using gaussian processes," *IEEE Transactions on Robotics*, vol. 29, no. 4, pp. 813–824, 2013.
- [27] J. D. Hernández, M. Moll, E. Vidal, M. Carreras, and L. E. Kavraki, "Planning feasible and safe paths online for autonomous underwater vehicles in unknown environments," in *Intelligent Robots and Systems* (IROS). IEEE, 2016, pp. 1313–1320.
- [28] J. D. Hernández, E. Vidal, M. Moll, N. Palomeras, M. Carreras, and L. E. Kavraki, "Online motion planning for unexplored underwater environments using autonomous underwater vehicles," *Journal of Field Robotics*, vol. 36, no. 2, pp. 370–396, Mar. 2019.
- [29] B.-J. Ho, P. Sodhi, P. Teixeira, M. Hsiao, T. Kusnur, and M. Kaess, "Virtual occupancy grid map for submap-based pose graph SLAM and planning in 3D environments," in 2018 IEEE/RSJ International Conference on Intelligent Robots and Systems (IROS). IEEE, 2018, pp. 2175–2182.
- [30] A. Hornung, K. M. Wurm, M. Bennewitz, C. Stachniss, and W. Burgard, "OctoMap: An efficient probabilistic 3D mapping framework based on octrees," *Autonomous Robots*, 2013.
- [31] F. S. Hover, R. M. Eustice, A. Kim, B. Englot, H. Johannsson, M. Kaess, and J. J. Leonard, "Advanced perception, navigation and planning for autonomous in-water ship hull inspection," *The International Journal of Robotics Research*, vol. 31, no. 12, pp. 1445–1464, 2012.
- [32] D. Hsu, J.-C. Latombe, and R. Motwani, "Path planning in expansive

- configuration spaces," in *Robotics and Automation*, 1997. Proceedings., 1997 IEEE International Conference on, vol. 3. IEEE, 1997, pp. 2719–2726.
- [33] V. A. Huynh, S. Karaman, and E. Frazzoli, "An incremental sampling-based algorithm for stochastic optimal control," in *Robotics and Automation (ICRA)*, 2012 IEEE International Conference on. IEEE, 2012, pp. 2865–2872.
- [34] J. Jackson, L. Laurenti, E. Frew, and M. Lahijanian, "Safety verification of unknown dynamical systems via gaussian process regression," arXiv preprint arXiv:2004.01821, 2020.
- [35] L. Janson, E. Schmerling, and M. Pavone, "Monte carlo motion planning for robot trajectory optimization under uncertainty," in *Robotics Research*. Springer, 2018, pp. 343–361.
- [36] L. E. Kavraki, P. Svestka, J.-C. Latombe, and M. H. Overmars, "Probabilistic roadmaps for path planning in high-dimensional configuration spaces," *IEEE transactions on Robotics and Automation*, vol. 12, no. 4, pp. 566–580, 1996.
- [37] S.-K. Kim, A. Bouman, G. Salhotra, D. D. Fan, K. Otsu, J. Burdick, and A.-a. Agha-mohammadi, "Plgrim: Hierarchical value learning for large-scale exploration in unknown environments," in *Proceedings of the International Conference on Automated Planning and Scheduling*, vol. 31, 2021, pp. 652–662.
- [38] S. M. LaValle and J. J. Kuffner Jr, "Randomized kinodynamic planning," The International Journal of Robotics Research, vol. 20, no. 5, pp. 378–400, 2001.
- [39] S. M. LaValle and R. Sharma, "A framework for motion planning in stochastic environments: modeling and analysis," in *Proceedings of 1995 IEEE International Conference on Robotics and Automation*, vol. 3. IEEE, 1995, pp. 3057–3062.
- [40] J. Le Ny and G. J. Pappas, "On trajectory optimization for active sensing in gaussian process models," in *Proceedings of the 48h IEEE Conference* on Decision and Control held jointly with 2009 28th Chinese Control Conference. IEEE, 2009, pp. 6286–6292.
- [41] Y. Li, Z. Littlefield, and K. E. Bekris, "Asymptotically optimal sampling-based kinodynamic planning," *The International Journal of Robotics Research*, vol. 35, no. 5, pp. 528–564, 2016.
- [42] Y. Lin and S. Saripalli, "Path planning using 3D dubins curve for unmanned aerial vehicles," in 2014 international conference on unmanned aircraft systems (ICUAS). IEEE, 2014, pp. 296–304.
- [43] W. Liu and M. H. Ang, "Incremental sampling-based algorithm for risk-aware planning under motion uncertainty," in 2014 IEEE International Conference on Robotics and Automation (ICRA). IEEE, 2014, pp. 2051–2058
- [44] I. Lluvia, E. Lazkano, and A. Ansuategi, "Active mapping and robot exploration: A survey," *Sensors*, vol. 21, no. 7, p. 2445, 2021.
- [45] B. Luders, M. Kothari, and J. How, "Chance constrained RRT for probabilistic robustness to environmental uncertainty," in *AIAA guidance, navigation, and control conference*, 2010, p. 8160.
- [46] B. D. Luders, S. Karaman, and J. P. How, "Robust sampling-based motion planning with asymptotic optimality guarantees," in AIAA Guidance, Navigation, and Control (GNC) Conference, 2013, p. 5097.
- [47] R. Luna, M. Lahijanian, M. Moll, and L. E. Kavraki, "Optimal and efficient stochastic motion planning in partially-known environments," in *The Twenty-Eighth AAAI Conference on Artificial Intelligence*, Quebec City, Canada, 27/07/2014 2014, pp. 2549–2555.
- [48] A. Majumdar and R. Tedrake, "Funnel libraries for real-time robust feed-back motion planning," *The International Journal of Robotics Research*, vol. 36, no. 8, pp. 947–982, 2017.
- [49] J. Meyer, A. Sendobry, S. Kohlbrecher, U. Klingauf, and O. von Stryk, "Comprehensive simulation of quadrotor uavs using ros and gazebo," in 3rd Int. Conf. on Simulation, Modeling and Programming for Autonomous Robots (SIMPAR), 2012, p. to appear.
- [50] H. Moravec and A. Elfes, "High resolution maps from wide angle sonar," in *Proceedings. 1985 IEEE International Conference on Robotics and Automation*, vol. 2. IEEE, 1985, pp. 116–121.
- [51] G. Morgenthal and N. Hallermann, "Quality assessment of unmanned aerial vehicle (uav) based visual inspection of structures," *Advances in Structural Engineering*, vol. 17, no. 3, pp. 289–302, 2014.
- [52] D. Nguyen-Tuong, M. Seeger, and J. Peters, "Model learning with local gaussian process regression," *Advanced Robotics*, vol. 23, no. 15, pp. 2015–2034, 2009.
- [53] H. Oleynikova, Z. Taylor, M. Fehr, R. Siegwart, and J. Nieto, "Voxblox: Incremental 3d euclidean signed distance fields for on-board mav planning," in 2017 IEEE/RSJ International Conference on Intelligent Robots and Systems (IROS). IEEE, 2017, pp. 1366–1373.
- [54] K. Otsu, G. Matheron, S. Ghosh, O. Toupet, and M. Ono, "Fast approximate clearance evaluation for rovers with articulated suspension

- systems," *Journal of Field Robotics*, vol. 37, no. 5, pp. 768–785, 2020. [55] È. Pairet, J. D. Hernández, M. Lahijanian, and M. Carreras, "Uncertainty-based online mapping and motion planning for marine robotics guidance," in *2018 IEEE/RSJ International Conference on*
- [56] È. Pairet, C. Chamzas, Y. Petillot, and L. Kavraki, "Path planning for manipulation using experience-driven random trees," *IEEE Robotics and Automation Letters*, vol. 6, no. 2, pp. 3295–3302, 2021.

Intelligent Robots and Systems (IROS). IEEE, 2018, pp. 2367–2374.

- [57] L. Palmieri, S. Koenig, and K. O. Arras, "RRT-based nonholonomic motion planning using any-angle path biasing," in 2016 IEEE International Conference on Robotics and Automation (ICRA). IEEE, 2016, pp. 2775–2781.
- [58] C. Park, J. Pan, and D. Manocha, "Itomp: Incremental trajectory optimization for real-time replanning in dynamic environments," in Twenty-Second International Conference on Automated Planning and Scheduling, 2012.
- [59] S. Patil, J. Van Den Berg, and R. Alterovitz, "Estimating probability of collision for safe motion planning under gaussian motion and sensing uncertainty," in 2012 IEEE International Conference on Robotics and Automation. IEEE, 2012, pp. 3238–3244.
- [60] P. Piniés and J. D. Tardós, "Scalable SLAM building conditionally independent local maps," in *Intelligent Robots and Systems*, 2007. IROS 2007. IEEE, 2007, pp. 3466–3471.
- [61] —, "Large-scale SLAM building conditionally independent local maps: Application to monocular vision," *IEEE Transactions on Robotics*, vol. 24, no. 5, pp. 1094–1106, 2008.
- [62] M. Pivtoraiko and A. Kelly, "Kinodynamic motion planning with state lattice motion primitives," in 2011 IEEE/RSJ International Conference on Intelligent Robots and Systems. IEEE, 2011, pp. 2172–2179.
- [63] E. Plaku, "Region-guided and sampling-based tree search for motion planning with dynamics," *IEEE Transactions on Robotics*, vol. 31, no. 3, pp. 723–735, 2015.
- [64] E. Plaku, L. E. Kavraki, and M. Y. Vardi, "Motion planning with dynamics by a synergistic combination of layers of planning," *IEEE Transactions on Robotics*, vol. 26, no. 3, p. 469, 2010.
- [65] M. Prats, J. Pérez, J. J. Fernández, and P. J. Sanz, "An open source tool for simulation and supervision of underwater intervention missions," in *Intelligent Robots and Systems (IROS)*, 2012 IEEE/RSJ International Conference on. IEEE, 2012, pp. 2577–2582.
- [66] F. Ramos and L. Ott, "Hilbert maps: Scalable continuous occupancy mapping with stochastic gradient descent," *The International Journal of Robotics Research*, vol. 35, no. 14, pp. 1717–1730, 2016.
- [67] J. Reeds and L. Shepp, "Optimal paths for a car that goes both forwards and backwards," *Pacific journal of mathematics*, vol. 145, no. 2, pp. 367–393, 1990.
- [68] J. Scharff Willners, D. Gonzalez-Adell, J. D. Hernández, È. Pairet, and Y. Petillot, "Online 3-dimensional path planning with kinematic constraints in unknown environments using hybrid A\* with tree pruning," *Sensors*, vol. 21, no. 4, p. 1152, 2021.
- [69] S. Scherer, S. Singh, L. Chamberlain, and M. Elgersma, "Flying fast and low among obstacles: Methodology and experiments," *The International Journal of Robotics Research*, vol. 27, no. 5, pp. 549–574, 2008.
- [70] R. Smith, M. Self, and P. Cheeseman, "Estimating uncertain spatial relationships in robotics," in *Autonomous robot vehicles*. Springer, 1990, pp. 167–193.
- [71] D. Strawser and B. Williams, "Approximate branch and bound for fast, risk-bound stochastic path planning," in 2018 IEEE International Conference on Robotics and Automation (ICRA). IEEE, 2018, pp. 7047–7054.
- [72] I. A. Şucan, M. Moll, and L. E. Kavraki, "The Open Motion Planning Library," *IEEE Robotics & Automation Magazine*, vol. 19, no. 4, pp. 72–82, December 2012.
- [73] W. Sun, S. Patil, and R. Alterovitz, "High-frequency replanning under uncertainty using parallel sampling-based motion planning," *IEEE Transactions on Robotics*, vol. 31, no. 1, pp. 104–116, 2015.
- [74] S. Suresh, P. Sodhi, J. G. Mangelson, D. Wettergreen, and M. Kaess, "Active SLAM using 3D submap saliency for underwater volumetric exploration," in 2020 IEEE International Conference on Robotics and Automation (ICRA). IEEE, 2020, pp. 3132–3138.
- [75] J. Van Den Berg, P. Abbeel, and K. Goldberg, "Lqg-mp: Optimized path planning for robots with motion uncertainty and imperfect state information," *The International Journal of Robotics Research*, vol. 30, no. 7, pp. 895–913, 2011.
- [76] E. Vidal, M. Moll, N. Palomeras, J. D. Hernández, M. Carreras, and L. E. Kavraki, "Online multilayered motion planning with dynamic constraints for autonomous underwater vehicles," in 2019 International Conference on Robotics and Automation (ICRA). IEEE, 2019, pp. 8936–8942.

- [77] J. Wang and B. Englot, "Fast, accurate gaussian process occupancy maps via test-data octrees and nested bayesian fusion," in 2016 IEEE International Conference on Robotics and Automation (ICRA). IEEE, 2016, pp. 1003–1010.
- [78] D. J. Webb and J. van den Berg, "Kinodynamic RRT\*: Optimal motion planning for systems with linear differential constraints," *CoRR*, vol. abs/1205.5088, 2012.
- [79] M. Yguel, O. Aycard, and C. Laugier, "Update policy of dense maps: Efficient algorithms and sparse representation," in *Field and Service Robotics*. Springer, 2008, pp. 23–33.
- [80] D. Youakim, P. Cieslak, A. Dornbush, A. Palomer, P. Ridao, and M. Likhachev, "Multirepresentation, multiheuristic a\* search-based motion planning for a free-floating underwater vehicle-manipulator system in unknown environment," *Journal of Field Robotics*, 2020.



Marc Carreras received the B.Sc. degree in industrial engineering in 1998 and the Ph.D. degree in computer engineering in 2003 from the University of Girona, Spain. He is currently an Associate Professor with the Computer Vision and Robotics Institute, University of Girona. From 1999 to 2019, he has participated in 24 research projects (European and national projects). He is an author of about 150 publications. He has supervised five Ph.D. dissertations and participated in several European autonomous underwater vehicle (AUV) competitions (five times

winner). His research activity mainly focuses on underwater robotics in research topics, such as intelligent control architectures, robot learning, path planning, and AUV design, modelling, and identification.



Èric Pairet received the B.Sc. degree in electronic engineering from University of Girona, Spain, in 2015, the Erasmus Mundus M.Sc. degree in computer vision and robotics from the University of Burgundy, France, University of Girona, Spain, and Heriot-Watt University, UK in 2017, and the M.Sc. in robotics and autonomous systems from The University of Edinburgh and Heriot-Watt University, UK, in 2018, where he is finishing his Ph.D. degree in robotics. He is currently a Senior Researcher at the Technology Innovation Institute, Abu Dhabi,

UAE. His research is focused on techniques capable of extracting and leveraging motion plan abstractions to efficiently define robotics behaviour, particularly for object manipulation and robot navigation applications.



Yvan Petillot is a Professor of Robotics and Autonomous Systems at Heriot-Watt University. He received the engineering degree in telecommunications with a specialization in image and signal processing, the M.Sc. degree in optics and signal processing, and the Ph.D. degree in real-time pattern recognition using optical processors from the Université de Bretagne Occidentale, Ecole Nationale Supérieure des Télécommunications de Bretagne (ENSTBr), France. He is interested in developing robotics solutions in the marine sector, supporting his long-

term vision of robot teams operating in hazardous environments, supported by remote human operators. Over the last 20 years, he has made major contributions to robot perception, navigation and planning in the underwater domain.



Juan David Hernández received the B.Sc. degree in electronic engineering from Pontifical Xavierian University, Colombia, in 2009, the M.Sc. degree in robotics and automation from the Technical University of Madrid, Spain, in 2012, and the Ph.D. degree in technology (robotics) from the University of Girona, Spain, in 2017. He worked as a Robotics Research Engineer at the Netherlands Organisation for Applied Scientific Research (TNO), The Netherlands, from 2017 to 2018. He was a Post-Doctoral Research Associate with Rice University, Houston,

TX, USA, from 2018 to 2019. He was a Senior Engineer for simulation of autonomous systems at Apple Inc., Sunnyvale, CA, USA, from 2019 to 2020. He is currently a Lecturer (Assistant Professor) with Cardiff University, UK, where he is part of the Centre for AI, Robotics and Human-Machine Systems (IROHMS). His research is focused on motion planning algorithms and human-robot collaboration. Dr. Hernández is a Senior Member of the IEEE Robotics and Automation Society.



Morteza Lahijanian is an Assistant Professor in the Dept. of Aerospace Engineering Sciences and Dept. of Computer Science (by courtesy) at the University of Colorado Boulder, USA and the director of Assured, Robust, and Interactive Autonomous (ARIA) Systems group. He received his B.S. in Bioengineering from University of California, Berkeley (2005), M.S. in Mechanical Engineering from Boston University (2009), and Ph.D. in Mechanical Engineering from Boston University (2013). He conducted his postdoctoral research in the Dept. of Computer

Science at Rice University. Prior to joining CU Boulder, he was a research scientist in the Dept. of Computer Science at University of Oxford, UK.